
Deniliquin Public Space Strategy

May 2018 for Edward River Council

Liesl Malan Landscape Architects in collaboration with Essential Economics





Acknowledgement of Country

We acknowledge the Elders both past, present and future and the Wamba Wamba and Perrepa Perrepa peoples whose traditional lands includes Deniliquin.

Future projects of the Deniliquin Public Space Strategy provide an opportunity to continue fostering dialogue with the Traditional Owners. Their input will enrich the project outcomes for the whole community.

Acknowledgements

Strategies are a product of conversations and workshops with many contributing committees and individuals. Particular thanks are due to;

Edward River Council

Julie Rogers Adam McSwain Michelle Cobb Ollie McNulty John Harvie Mark Dalzell Cian Middleton Mayor Norm Brennan Former Administrator Ashley Hall

The Deniliquin Public Space Working Group

Kelli Crossley Felicity Michael Mari Drennan Frank White Justine Keech Janet Renehan

Stakeholder Groups

Deniliquin Business Chamber The Lagoons Group Deniliquin Child Care Centre Intereach Deniliquin Yarkuwa Indigenous Knowledge Centre

The Project Team

direction for the project.

Team members:

Essential Economics provided peer review Team member

John Henshall

Disclaimer

•

All elements of this project have been prepared with care and diligence. We have endeavoured to understand the challenges and opportunities for the community of Deniliquin and to use this as the basis of the project process. The suggested outcomes are based on our professional experience as Landscape Architects. They have been provided in good faith and in the spirit of offering support and encouragement. Further Council and community collaboration will be needed to ensure ownership of future project direction and outcomes. All final decisions rest with Edward River Council and no financial responsibility will be accepted by LMLA.

Glossary

ERC Edward River Council LMLA Liesl Malan Landscape Architects DPSS Deniliquin Public Space Strategy ERCOSS Edward River Council Open Space Strategy

Note

Outlined text provides hyperlinks to further information. Please use the pdf version to access these links.



Liesl Malan Landscape Architects were the lead consultants providing strategic

Liesl Malan Registered Landscape Architect Claire Reynolds Registered Landscape Architect Georgia Carroll Graduate Landscape Architect

LM·LA Deniliquin Public Space Strategy Contents

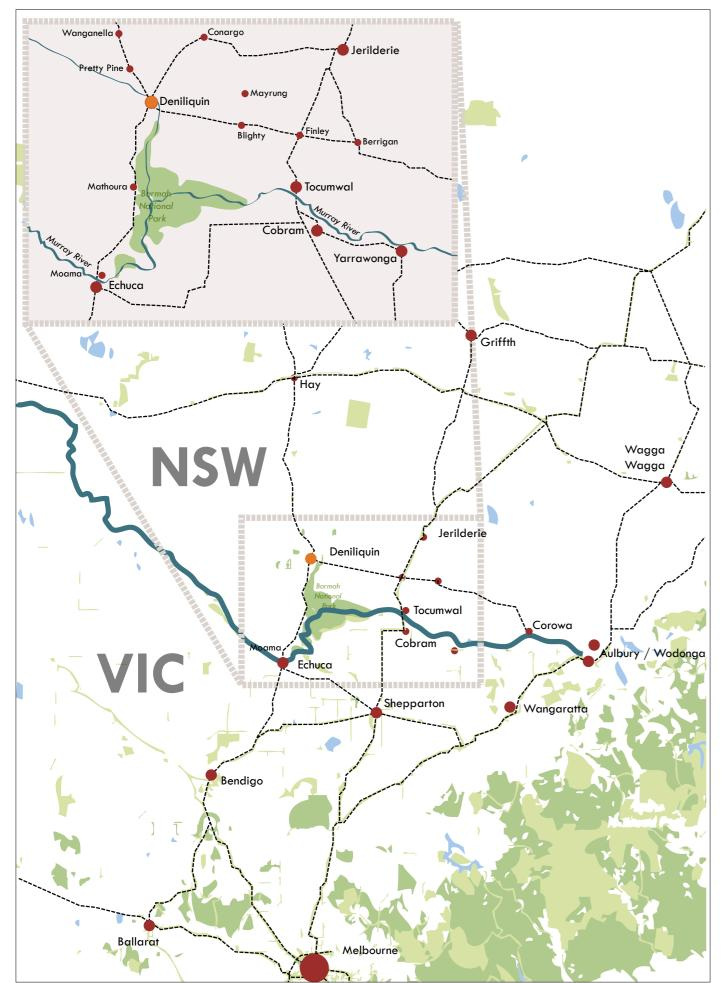
	Deniliquin Public Space Strategy	
	Acknowledgement of Country	
	Acknowledgements	. 2
	The Project Team	
	Contents	3
	Executive Summary	4
	Project Summary Plan	5
	Introduction	6
	Thriving Deni	12
	A vision for the future	
	Project process	14
	Project process	
	Community Involvement	16
	Action Plan	17
	Actions and implementation	17
	Strategic Directions	18
Vision & Strategy	Economic, Social & Environmental Strategic Direction	s18
· · · · · · · · · · · · · · · · · · ·	Economic Development	
	Social & community development	
	Environment - natural & built	
	Key plan	
	Welcome to Deni	
Welcom to Deni	Strengths, Weaknesses, Opportunities and Threats	
No Den	Vision for the Future	
	Town Approaches	
	Approach Street Tree Planting	
	Crispe Street - Tree Planting Sketch Concept Plan	
	Ochtertyre Street - Tree Planting Sketch Concept Plan	
	Highway Planting	38
	Sections	
	Residential Streets	39
	Tree Planting	39
	Gateway Roundabout	41
	Tree species options	41
	Town Entry Signage	41

	Deni Central	.42
Deni Central		
· · · · · · · · · · · · · · · · · · ·	Vision for the Future	42
	Town centre	43
	Deni Central Plan	.44
	Precinct Plan	.45
	Lighting Concept Plan	.46
River	River Front & Centre	. 50
Front & Centre	Strengths, Weaknesses, Opportunities and Threats	
Centre	Vision for the Future	50
	River Foreshore	.51
	Strengths, Weaknesses, Opportunities and Threats	51
	Vision for the Future	51
_	Edward River Town Plan	. 52
	Amphitheatre Sketch Concept Options	.53
Living	Living Lagoons	. 54
Lagoons		
******	Vision for the Future	54
	Living Lagoons Plan	. 55
	Living Lagoons East Plan	
	Living Lagoons Central Plan	
	Living Lagoons West Plan	
	Living Lagoons Sketch Concepts	
	Project Implementation	
	Appendix	
	How does Deni compare?	
	Issues and Opportunities Plans	
	Project feedback matrix	
	Links to further information.	91

Edward River Council Document Set ID: 39861 Version: 5, Version Date: 22/06/2018



LM·LA **Deniliquin Public Space Strategy**



Edward River Council Document Set ID: 39861 Version: 5, Version Date: 22/06/2018

Executive Summary

Project overview

The original project brief for the Deniliquin Public Space Strategy (DPSS) was developed in response to community requests to improve the appearance of the town, particularly the main Central Business District (CBD) streets, the town entries and the riverfront. The original Public Space Strategy was to include five projects identified by the community. Edward River Council's expectations were that the projects may be:

- Street trees
- Rest areas on the south-eastern entry to town
- Approaches to town
- Deniliquin commercial centre
- Cobb Highway (as one of the main roads into town) Riverwalk

Since then significant funding has been received for the following projects:

- **CBD** Masterplan
- **Riverfront Masterplan**
- Arts & Culture Strategy
- Sports Precinct
- Swimming Centre

This is a great outcome for the town, Edward River Council (ERC) and the region more broadly. In response, Liesl Malan Landscape Architects (LMLA) adopted a flexible approach to the Deniliquin Public Space Strategy and in consultation with ERC, shifted the project to provide an overarching strategy for the future of Deniliquin.

The Deniliquin Public Space Strategy focuses primarily on public spaces. It also extends to include a strategic overview of economic, social and environmental issues for Deniliquin more broadly. More in depth data analysis and strategic direction will be required for all of these areas in future projects. Edward River Council is a new organisation and further integration will be needed as new policies, strategies and projects are developed. In the meantime, the DPSS provides a framework and a foundation for new projects as funding becomes available.

The Deniliquin Public Space Strategy:

- · identifies key public space precincts and provides a clear direction for each
- provides an economic, social and environmental framework for Deniliquin based on specific opportunities and challenges for the town
- outlines some of the future work needed to facilitate an integrated approach, deliver value for money on future projects and to help ensure great outcomes for Deniliquin.





3 **River Front & Centre**

Vision for the future

- Deniliquin is well known as a River Town. The Wamba Wamba and Perrepa Perrepa people's relationship with the river and the surrounding landscape is acknowledged and celebrated. The River is valued for its social, economic and environmental contribution. It is a public asset, shared and enjoyed by all. The levee continues to provide flood protection, but doesn't disconnect the river from the town. Commercial enterprise is encouraged, providing public
- access to the river is retained.
- Key Outcomes for the Future
- Provide access for all abilities to the River wherever possible
- Provide shade and seating options
- Manage invasive species, erosion and rubbish Support active recreation such as waterskiing and speed boating in appropriate
- locations
- Foster more low impact and passive recreation sports
- Provide launch points and ramps to facilitate public access to the river

1 Welcome to Deni

Vision for the Future

Access into Deniliquin is easy, welcoming and interesting with streets shaded by trees. Online information is contemporary, content rich and creates a favourable impression of Deniliquin before you even arrive. Rest stops are conveniently located with enough room for large vehicles, clean and safe facilities. Residents enjoy the welcoming approaches into town and visitors leave thinking they'd be happy to live here and tell their friends how welcoming Deni is.

Vision for the Future

Support husiness resilience

Culture Strategy

- Key Outcomes for the Future
- Upgrade all town entries, including signage
- Remove old shire boundary signs

connections

cyclist

ŏ

destrian

U

- Develop a Street Tree Masterplan and implement planting Enhance rest stops and link to future Public Toilet Review
- Upgrade pedestrian connections, parking and wayfinding

Deniliquin Public Space Strategy

Thriving Deni - A Vision for the Future

Deniliquin is a great place to live and visit and has a sustainable future. The community is resilient and the local economy is strong. People choose to live in Deniliquin because it offers a great range of services and opportunities for a country town. Indigenous connection to Country is acknowledged and enriches the cultural and economic life of Deniliquin. It's a great place for kids to grow up. They experience the value of being part of a community, life on the land and the importance of caring for the natural

Older citizens are valued and they choose to stay in the community with integrated facilities to support them. The town centre is easy to navigate, park, walk and ride a bike in. The town is actively growing and there is a diverse economy of agriculture, industry, commercial, retail and tourism.

Deniliauin has a story of its own to tell and this is reflected in the clear and distinct identity it projects. The past is acknowledged and respected. The community are looking to the future and have made a collective decision to defy political and economic trends for regional towns in Australia by actively growing.

Core principles

The core principles of the Deniliquin Public Space Strategy are: Access for all abilities

- More trees, more shade, better streets
- Safe, welcoming footpath connections
- Robust materials chosen with care
- Doing more with less



4 Living Lagoons

Vision for the Future

- The Living Lagoons are a connected and integrated series of parks and • wetlands for people, plants and animals. This brings a strong sense of nature right into the town. The Living Lagoons provide habitat opportunities, and native fish breeding programs are restocking the Edward River.
- The Living Lagoons, the River and the CBD are closely integrated with facilities for a range of outdoor activities which contribute to good health and wellbeing outcomes. This supports tourism and social connections and makes the town an attractive place to live by providing a green spine through the
- town for both residents and visitors. * Key Outcomes for the Future
- Provide access for all abilities
- Build on and extend the work undertaken by many community members in the Lagoon Parks over the years
- Incorporate stormwater filtration and water sensitive urban design in the
- lagoons

8

Rest stop

Deni Central extent

- Plant large trees in the Living Lagoon parks to help reduce the urban heat island effect
- Develop a proactive and effective weed management program which is tailo
- to seasonal conditions
- Provide spaces which facilitate a range of outdoor activities



River Front & Centre extent River Front & Centre Foreshore Living Lagoons extent l:3

Lagoon park & waterbody



Proposed future path

We've heard you and we're getting on with it.

The Deniliquin Public Space Strategy is now complete after some great community engagement and hard work. This Summary Plan outlines some of the key actions the Strategy has proposed and future work to be completed. There is an extensive Report document which supports this Plan with more information on these projects and future directions. If you would like to read the Report you can find it in Project HQ, at the Council offices and online at www.edwardriver.nsw.gov.au



Thank you to everyone who contributed to this project. We look forward to seeing many positive impacts of this project in the future for the community of Deniliquin.

Laneway connections Document Set ID: 39861 Version: 5, Version Date: 22/06/2018

Proposed entry sign location





Client:

Sheet: Summary Plan Edward River Council

Scale: 1:3,000 @ A1 | Designed by: LMLA Dec 2017 Revision: Drawn by: GC 20.03.2018 C Liesl Mala

Project context and background



Riverina Bioregion

Project background

The project brief for the Deniliquin Public Space Strategy was developed in response to community and ERC concerns about the aesthetic presentation of Deniliquin. Although it's a great town with many features, the public spaces and town centre overall are run down. The timing of the Deniliquin Public Space Strategy aligns with recent funding announcements. This presents a 'once in a generation' opportunity to set a clear vision for the future and to move from reactive to proactive resource allocation.

Landscape context

1

Australia is the driest inhabited continent with some of the world's oldest, shallowest and most weathered soils. The Riverina floodplain is part of this ancient landscape and the community of Deniliquin have adapted to the cycles of drought and flood which are part of life in this region.

The Riverina floodplain extends from Ivanhoe in the north, to Bendigo in the south, and from Narrandera in the east to Balranald in the west. It has a persistently dry semi-arid climate, characterised by hot summers and cool winters. The Riverina is dominated by river channels, floodplains, swamps, lakes and lunettes that are all of Quaternary age.

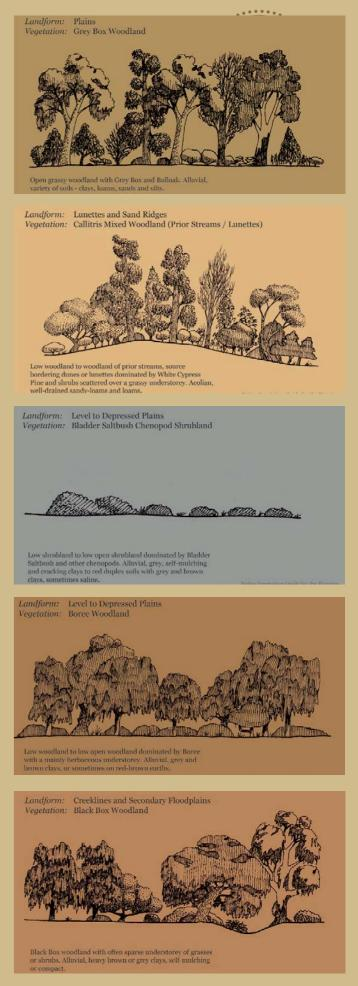
Modern river channels support River Red Gum (Eucalyptus camaldulensis) and River Cooba (Acacia stenophylla) plant communities. The soils are generally sandy and the understorey species mix varies according to seasons and levels of inundation. Nearby on the higher, more saline heavy grey and brown clays Black Box (Eucalyptus largiflorens) woodlands dominate with an understorey of salt-tolerant grasses, saltbushes and native daisies. On the highest, rarely flooded terraces, Yellow Box (Eucalyptus melliodora) and Grey Box (Eucalyptus microcarpa) communities occur.

The sandy rises, levees, old watercourse channels, dunes and lunettes tend to be favoured by Cypress Pine vegetation communities, especially White Cypress Pine (Callitris glaucophylla). Further from the rivers, many plains are treeless and carry saltbush shrubland, composed of Old Man Saltbush (Atriplex nummularia), Bladder Saltbush (Atriplex vesicaria), Cotton Bush (Maireana aphylla) and native grasslands (Danthonia spp and Stipa spp) The backplains were once dominated by Myall (Acacia pendula) shrubland and old man saltbush vegetation communities, but these have been mostly cleared.

Next to rivers and creeks, shrublands of lignum and native shrubs dominate the flats and low-lying swamps. Swamps tend to have wide margins of River Red Gum, Black Box with native reeds, grasses and floating water plants.¹


Riverina Biodiversity, NSW Office of Environment & Heritage

Edward River Council Document Set ID: 39861 Version: 5, Version Date: 22/06/2018



Adapted from Native Vegetation Guide for the Riverina (Kent et al, Charles Sturt University 2002)

Project context and background



Site photos



Connection to Country

The Wamba Wamba and Perrepa Perrepa people of this region developed a way of life over many generations which was in harmony with the land and its natural rhythms. They developed a sophisticated farming system based on the indigenous vegetation communities which supported large family groups.

Their connection to Country has not always been acknowledged in Australia, but there has been a significant and public shift in Deniliquin in recent months to acknowledge shared stories, culture and connection to place. Acknowledgement that tragic events and policies had a direct and adverse impact on the local community is a key foundation to building a respectful and collaborative working relationship. Their knowledge and stories enrich the story of Deniliquin, contribute depth and meaning, and help to find better ways in the future.

Changes in agriculture

Early colonial settlers claimed significant areas of land in the Deniliquin region and the subsequent disruption to Traditional land management broke the symbiotic relationship which had existed for generations. Land was cleared and a new era began as the Riverina Plains became a crucial part of the global wool market.

Australia produces over half of the world's Merino wool and the region just north of Deniliquin is central to the Australian Merino industry, with local stud farms providing the foundation of the Merino wool industry. The Peppin Merino was bred on the Riverina Plains to not only survive harsh Australian conditions, but to thrive in them and to produce a fleece of exceptional quality.

In years of good rainfall, the Southern Riverina provided decent pasture and the region was prime sheep and wool country, with the many creeks and streams providing water supplies for stock.

Regular droughts led many early landowners to begin experimenting with irrigation. It was not until 1935 however, that construction of the Mulwala Canal and Yarrawonga Weir finally brought more reliable water supplies to the region. Irrigation fundamentally altered agriculture and allowed local families to diversify their farming operations.

Changes in recent years to water allocation and availability have had significant impacts on agriculture in the region and as a consequence, impacts on related industries and services.



The Basin Plan involves a range of elements and impacts for the GMID (Goulburn-Murray Irrigation District) and its regional community:

- Total available water use have been reduced by over 300GL that is a 20% reduction
- The dairy sector has carried the majority of that reduction, down by 234GL. That reduction is equivalent to future lost annual production with a value of \$200 million /yr
- As a consequence dairy processing will see a fall in the value of annual output of \$360 million / yr
- Mixed farming will also lose annual value of a further \$25 million / yr
- Taken together this has resulted in a loss of \$525M / yr and 1,000 jobs across the region, but has been offset in the short term by 700 jobs resulting from the capital injection from the Basin Plan
- The loss in jobs is expected to be felt less in the east of GMID and around Shepparton because this is where the majority of the jobs resulting from the capital injection would occur
- The reduction has also increased the future vulnerability of the dairy sector, as the volume now available in a drought year is only 26% of the volume available in an average year. In the past drought the sector suffered when it had access to 50% of the average allocation
- Basin Plan water recovery and the continued expansion of horticulture mean that the impact of the next drought will be twice as severe as the last one, with horticulture now needing 75% of the available water compared with the 40% it used in the Millennium drought
- The reduction has had little impact on horticulture in the GMID to - date although it will constrain future growth. However, the reduction has already constrained future growth at the scale of the SCB.

RMCG, Basin Plan - GMID socio-economic impact assessment Final Report (October 2016)

Project context and background

Expected changes

Annual mean temperatures for 2017 were above, to very much above, average for the majority of Australia. and record warm for much of central and southern Queensland, adjacent parts of northern New South Wales and an area of the central coast of New South Wales¹. All years from 1997 to 2013 were warmer than the 1961-1990 average, an unprecedented sequence in the historical records. Since the start of this century, all years have recorded an annual average temperature more than 0.5°C warmer than the 1961-1990 average. The hottest year on record for NSW was 2009 when the average temperature was 1.37°C above the 1961-1990 average.2

Deniliquin is getting hotter and extreme weather events are expected to increase in both frequency and severity. Compared to NSW overall, the average age in the town is older, unemployment is higher and average income rates are lower. This makes Deniliguin particularly vulnerable to the economic, social and environmental impacts of heat waves, storm events and a hotter town environment.

'By 2030 maximum temperatures are projected to rise by 0.7°C and continue to rise by 2.1°C by 2070. Mean temperatures are projected to rise by 0.7°C by 2030. The increases are occurring across the state. All models show there are no declines in mean temperatures for NSW.³

Resilience in a changing world

Resilient Melbourne sets out the first resilience strategy for Greater Melbourne. It is a joint project of 32 metropolitan Melbourne councils, Melbourne's academic, business and community sectors and the Victorian Government. The initiative is supported by 100 Resilient Cities and pioneered by the Rockefeller Foundation. It sets out the following process for action:

Adapt

Reduce our exposure to future shocks and stresses Survive Withstand disruptions and bounce back better than before Thrive

Significantly improve people's quality of life

Embed

Build resilience thinking into our institutions and ways of working

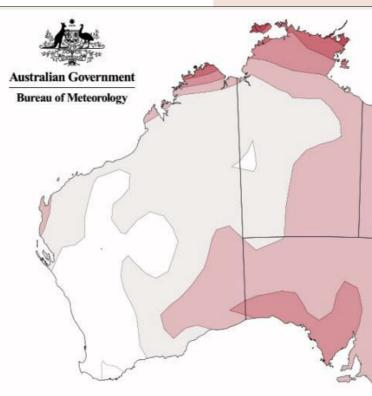
Resilient Melbourne shows the importance of proactively acknowledging the impacts of chronic stresses and more acute shocks on the community. It presents a strategy for collaboration across Council, emergency service authorities, service providers and community based organisations. Although developed as a model for resilient cities worldwide, it presents a framework which could be adapted and used in regional towns like Deniliquin. While rapid population increases are a chronic stress factor for many cities, lack of population growth is a significant challenge for Deniliquin. While the current growth rate is positive, it is very low and increases in the urban population of towns are often as a result of losses in the district more broadly as people move from rural areas into town.

http://www.bom.gov.au/climate/current/annual/aus/

New South Wales climate change snapshot, (Adapt NSW : November 2014), NSW Government, Office of Environment & Heritage

Growing enough to sustain the current level of service doesn't sound difficult to achieve. However, in an overall economic and political context which focuses resources towards regional cities and centres, successful regional towns need to actively swim against the tide to arrest the trend which gradually undermines their facilities, services and opportunities. Changing the growth trend for Deniliquin will require commitment to a single, shared vision for the future.

> **Climate projections** for NSW from Adapt NSW, Office of Environment and Heritage

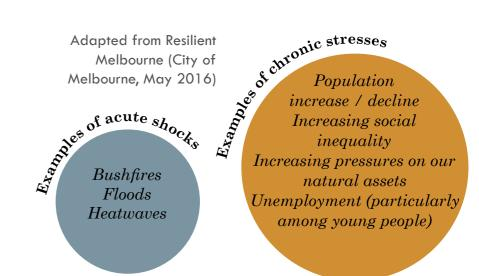


Chance of exceeding the median Max Temp December 2017 to February 2018 Product of the Bureau of Meteorology

http://www.bom.gov.au/climate Commonwealth of Australia 2017, Australian Bureau of Meteorology

ibid

Edward River Council Document Set ID: 39861 Version: 5, Version Date: 22/06/2018



	2020 - 2039 Mean Min. Max.	+0.68°C +0.66°C +0.70°C	2060 - 2079 Mean Min. Max.	+2.08°C +2.11°C +2.10°C				
	Summer Autumn Winter Spring	+0.90°C +0.61°C +0.42°C +0.77°C	Summer Autumn Winter Spring	+2.41°C +2.02°C +1.66°C +2.24°C				
80 75 (%) dway xew 55. iei								

Deniliquin

ວ Chance Chance 20 Issued: 16/11/201 Model Run: 12/11/201 Base Period: 1981-201

exceeding

of 35

40

LM·LA

Deniliquin Public Space Strategy

How does Deni compare to other towns?

A snapshot of Deniliquin

The population of Deniliquin on census night in 2016 was 7,434, with a higher proportion of women (51.8%) than men (48.2%). The median weekly household income (\$1,048) was 30% lower than the NSW median (\$1,486). This is partly balanced by lower monthly mortgage repayments (\$1,083) compared to the NSW median (\$1,989). Deniliquin's median weekly rent (\$195) was just over half of the NSW rate (\$380 per week). This pattern presents both challenges and opportunities for the local community. Council and service providers.

On a percentage basis, Deniliquin had fewer married people (44.9%) compared to NSW (48.7%). There was also a higher percentage of divorced people (10.4%) when compared to NSW (8.4%). The median age of 45 was higher than the NSW median of 38. More community members were over seventy (17%) than the state (11.1%). This makes the average age in Deniliquin significantly higher than the national average (10.7%) of people over seventy.

A high percentage of people in Deniliquin where born in Australia (82.3%) compared to the NSW average percentage (65.5%). A comparatively high number of people identified themselves as Aboriginal and / or Torres Strait Islanders (4.6%) compared to the average for NSW (2.9%).

In an age where access to technology is a key requirement for education, work, medical use and social connections, the percentage of dwellings without access to the internet (25.5%) compared to the NSW percentage (14.7%) is high. This presents significant challenges for the community and places greater importance on providing internet access in public places.

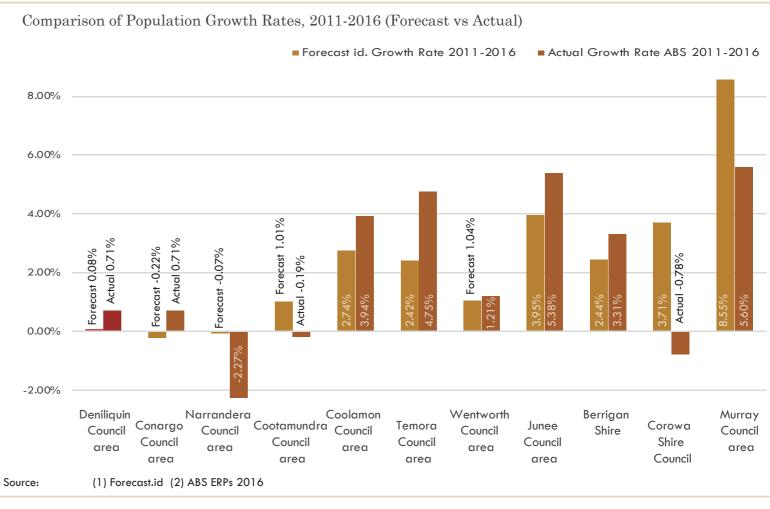
Deniliquin has struggled with relatively high unemployment rates. Unemployment is a challenge for most Australian country towns, but the combination of several factors has hit Deniliquin particularly hard. Some of these factors include:

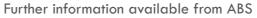
- · changes to water availability, which have had a direct impact on local farmers, related service industries, agricultural output and value added produce
- closure of the local abattoir
- loss of much of the Red Gum timber industry

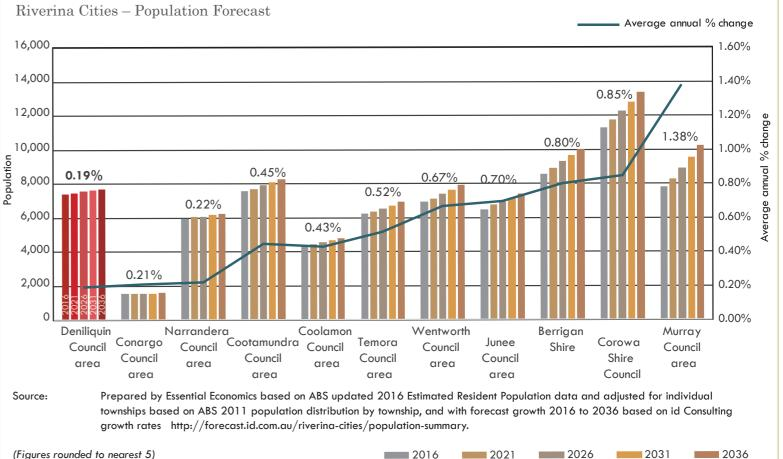
Due to the NSW Council amalgamation process, data for the individual towns has been interpolated from earlier data (before amalgamations) to develop the Riverina Cities - Population Forecast graph on the right. The following steps were taken by Essential Economics:

- 1. The proportion of population in the councils that later merged taken as ratios from the last data available (2015) (e.g. 83% of Deniliquin+Conargo population were in Deniliquin at this time)
- 2. Take latest ERP data from the ABS for current LGAs
- 3. Apply ratios from step 1 to extrapolate back to original LGA areas (e.g. 83% of current Edward River population = Deniliquin)

Apply forecast.id growth rates to this ERP data to recalculate forecasts 2016 to 2036





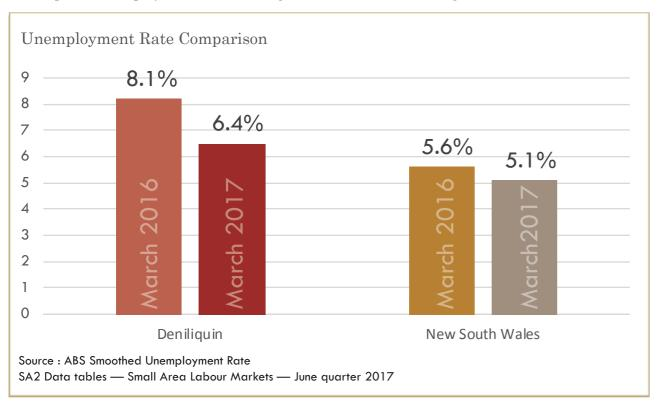


2021

Edward River Council Document Set ID: 39861 Version: 5, Version Date: 22/06/2018

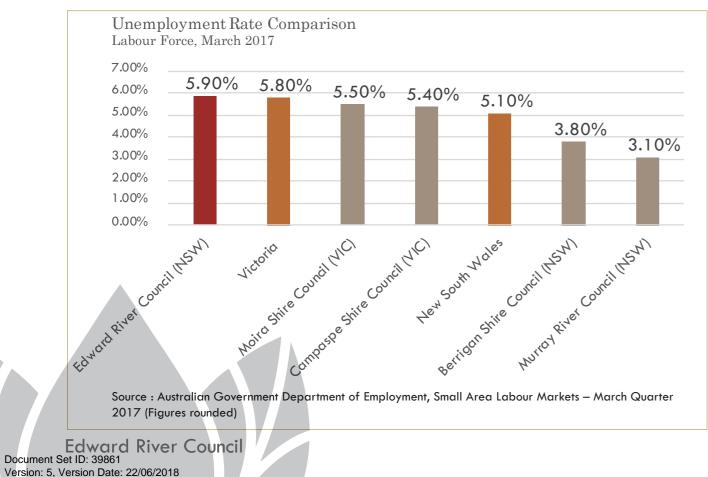
Q

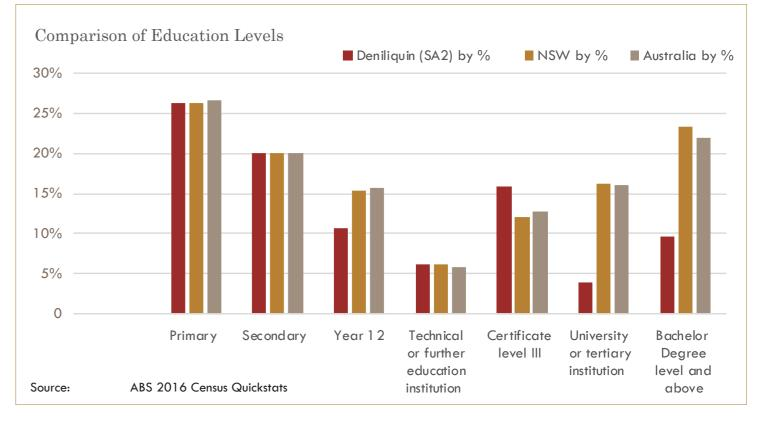
How does Deni compare to other towns?



Deniliquin's unemployment rate was higher than the NSW average in both 2016 and 2017.

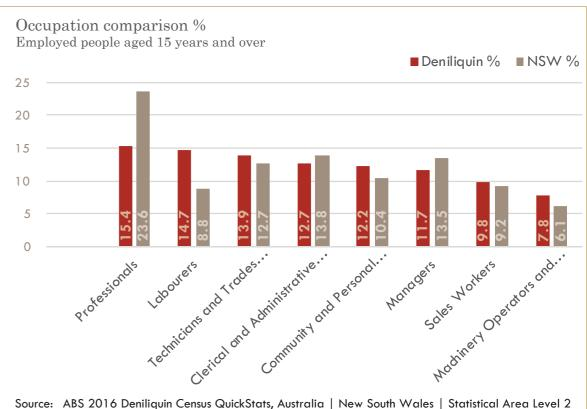
It was also higher than many of the other Councils in the wider region.

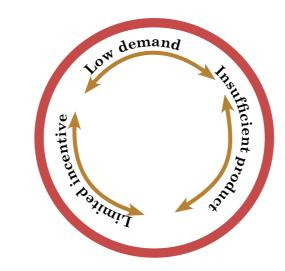




According to the 2016 ABS Census, the same percentage of children were in primary school as the NSW average. The percentage of secondary school students was also the same as the NSW average. The percentage of people with 'technical or further education institution' qualifications was also the same as the NSW average. The percentage of people who have completed Year 12 was lower than the NSW average. A higher percentage of people had Certificate Level III compared the NSW average, however, 'university or tertiary institution' qualification was significantly lower than the NSW average. 'Bachelor degree level and above' was also significantly lower than the NSW average. Percentages for NSW and Australia are consistent across all categories.

These statistics and trends highlight the importance of equitable, easily accessible and welcoming, public spaces for Deniliquin.





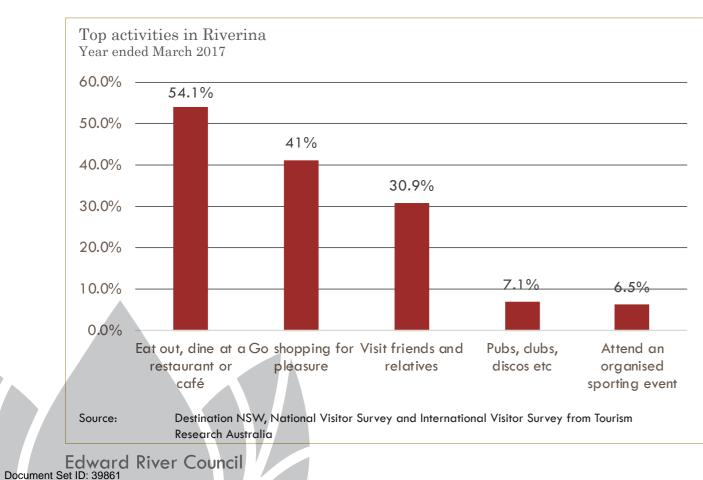
The challenge of regional tourism in Australia

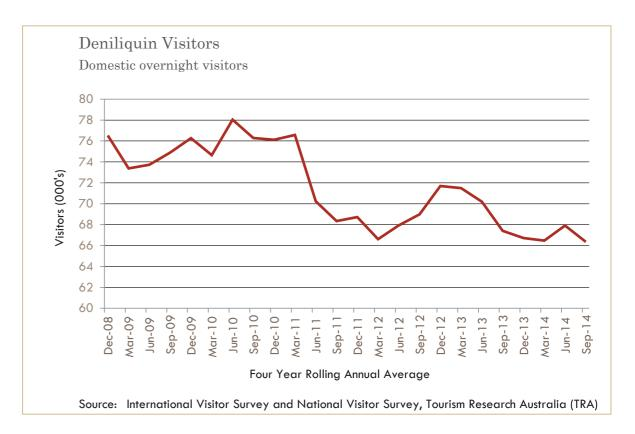
Version: 5, Version Date: 22/06/2018

According to Destination NSW, domestic overnight visitor numbers to Deniliquin declined between December 2008 and September 2014. Overall, tourism trends in regional Australia have not been strong in recent decades. Tourism Research Australia shows the 'total number of day trips in Australia by residents' for NSW in 1999 was 59,112. In 2004, the figure dropped to 40,491. Although it has gradually risen since then, in 2016 the number was 57,571, which was still less than in 1999 and a 3% decline overall. The 'total nights in Australia by residents' figure for NSW overall increased from 26,533 in 1999 to 29,188 in 2016. At 10%, this increase is still modest.

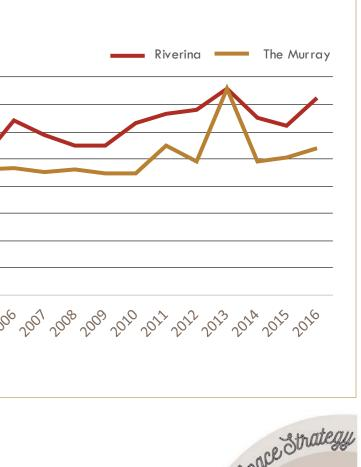
Attracting tourism to the region however is challenging. According to Destination NSW, the top two activities for the Riverina between April 2016 and March 2017 were 'eat out, dine at a restaurant or cafe' and 'go shopping for pleasure'. Offering a range of dining and shopping choices has been a significant challenge for Deniliquin for quite some time. The lack of choice was an issue highlighted by many community members in the project feedback they provided.

In many respects, Deniliquin has been caught in a cycle - struggling to attract visitors because there is insufficient product and choice on offer - this results in low demand and consequently makes it difficult to attract new businesses or investment. In such a challenging market, point of difference, authenticity, collaboration and creative thinking are all likely to be needed to break this negative cycle.





National Visitor Survey Results Day trips in Australia by residents 1,600 1,400 1,200 1,000 800 600 400 200 The number of domestic 0 overnight trips in 2003,004,005,006,001 New South Wales Destination NSW increased by 5.6% (year ended June Source : Tourism Research Australia



LM·LA Deniliquin Public Space Strategy Thriving Deni

Supported by and developed in collaboration with the community



Thriving Deni

When we asked Deniliquin residents about their vision for the future, many said they considered their community to be resilient. Given the economic challenges they've faced in recent decades and the inevitable cycle of drought and flood which has always been part of life on the Plains, it's clear that they have a strong foundation of resilience on which to build the future. They rejected our original suggestion of *Resilient Deni* and chose *Thriving Deni* instead.

A vision for the future

Deniliquin is a great place to live and visit and has a sustainable future. The community is resilient and the local economy is strong. People choose to live in Deniliquin because it offers a great range of services and opportunities for a country town.

Indigenous connection to Country is acknowledged and enriches the cultural and economic life of Deniliquin.

It's a great place for kids to grow up. They experience the value of being part of a community, life on the land and the importance of caring for the natural environment.

Older citizens are valued and they choose to stay in the community where there are integrated facilities to support them.

The town centre is easy to navigate, park, walk and ride a bike in. The town is actively growing and there is a diverse economy of agriculture, industry, commercial, retail and tourism.

Deniliquin has a story of its own to tell and this is reflected in the clear and distinct identity it projects. The past is acknowledged and respected. The community are looking to the future and have made a collective decision to defy political and economic trends for regional towns in Australia by actively growing.

Edward River Council Document Set ID: 39861 Version: 5, Version Date: 22/06/2018



Core principles

Core principles for the future

Based on community input, discussions with Edward River Council Councillors and staff and our professional experience of working with Australian regional cities and towns, a series of core principles have been developed for the Deniliquin Public Space Strategy.

Community feedback shows support for:

- more events
- more diversity (particularly of retail choice)
- valuing the assets Deni has already
- making Deni even better
- doing things better in the future

In response to all of the feedback received and the opportunities identified by the project team, the following principles have been developed to guide future projects in Deniliquin.

Access for all abilities

The average age of our population, particularly in Australian country towns, is getting older. Socially, it's important to ensure as many people as possible are able to participate in community life. This requires a commitment to an overall vision for Deniliquin as an equitable, welcoming and inclusive town which actively seeks to provide *access for all abilities* in public places as a core requirement by:

- incorporating this vision in the Edward River Council Disability Inclusion Action Plan 2017
- requiring new buildings and public spaces to consider the needs of those with mobility issues / social challenges first to ensure good facilities for everyone
- integrating access for all abilities in sensitive and well resolved designs for public facilities as they are gradually upgraded
- developing clear standards and guidelines for all new facilities to ensure they are welcoming and inclusive

More trees, more shade, better streets

Overhead powerlines in CBD streets have constrained opportunities for consistent boulevard tree planting. A more flexible and proactive approach to future street tree planting will be needed to create streets which are cooler and greener. Incorporating more shade into the streetscapes will create a more welcoming town centre for both visitors and residents. Overall:

- plant more trees
- plant large trees wherever possible
- balance the needs of both trees and infrastructure

Safe, welcoming pedestrian & cyclist connections A network of footpaths, laneways and trails already exists. Many of them are however, fairly unwelcoming, not well connected and / or difficult for those with mobility challenges to use. This should be addressed by:

- providing shade
- prioritising pedestrian and cyclist needs over vehicle needs wherever possible
- improving connections, links and crossings to facilitate more walking and cycling
- · incorporating a series of modest, but creative, laneway interventions to improve these connections
- including small, well-conceived and beautifully implemented art projects to add a level of interest and cultural richness to the town
- street parking areas

Robust materials chosen with care

Materials selected should:

- be more than 'just serviceable'
- be respectful of the region's history, appropriate to a strong future for the town and specifically chosen for Deniliquin
- be appropriate to the local climate which has long, hot summers and cold winter nights
- age well with minimal maintenance
- be long lasting and not create unnecessary waste / landfill
- be comfortable to sit on / use

Doing more with less

Resourcing and funding for regional councils in Australia is a significant challenge which should be acknowledged by:

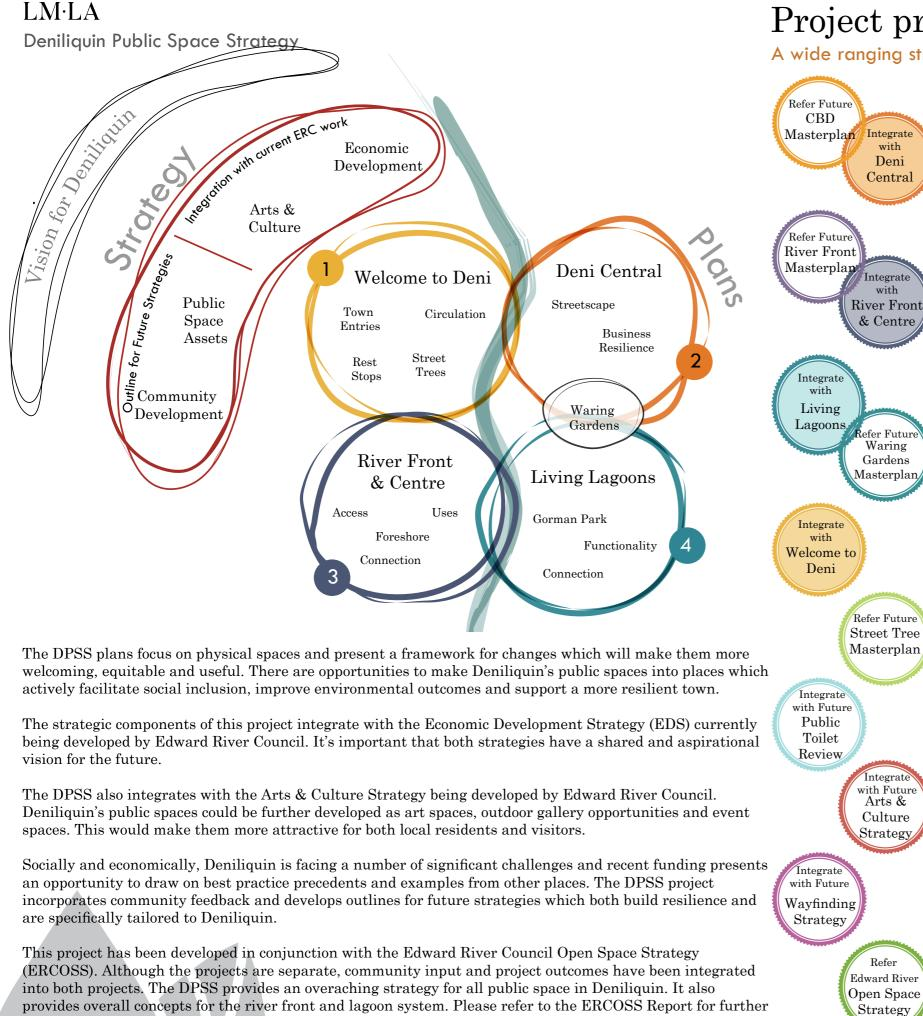
- carefully considering maintenance requirements during the design phase of all projects
- considering local resources / skills and developing well resolved designs accordingly
- improving connections between existing assets and supporting existing
- · community volunteer groups, before creating new assets
- · developing a Project Impact Matrix

Edward River Council Version: 5, Version Date: 22/06/2018

improving shade and safety and making the laneways welcoming to encourage staff to park in off-







Edward River Council Document Set ID: 39861 Version: 5, Version Date: 22/06/2018

detail on individual parks, reserves and sporting facilities.

Project process

A wide ranging strategy developed through an inclusive process

Project process Stage 1 - Existing conditions analysis & site investigation · understanding the existing conditions, opportunities and challenges was extended to form the basis of both the plans and the strategy components extensive background research was completed and a full list of the documents reviewed is included in the DPSS Background Document Audit. (link) a community event was held to introduce the DPSS to the residents of Deniliquin and to understand what the community members think Deniliquin needs to thrive in the future

their comments at their convenience

Stage 2 - Options and strategic direction

Stage 3 - Draft Plans & Report

- Living Lagoons
- and provide outlines for future work
- Edward River Council work
- strategic components,

Stage 4 - Public Space Strategy

Stage 5 -

- and operational plans in the future

an online survey and a pop up shop were designed for residents to leave

· preliminary projects focus areas with issues and opportunities were presented to the Council and the community through a discussion paper, opportunity and constraint plans and a second community event

community feedback was collated into a detailed and categorised list to ensure all comments were integrated into the project

due to new funding announcements the project was extended to include an over-arching vision for Deniliquin which will help to guide all future projects toward the same goal of a thriving town

• four focus project areas were established to cover the public spaces of Deniliquin - Welcome to Deni, Deni Central, River Front & Centre and

concept plans were produced for each focus area to identify opportunities

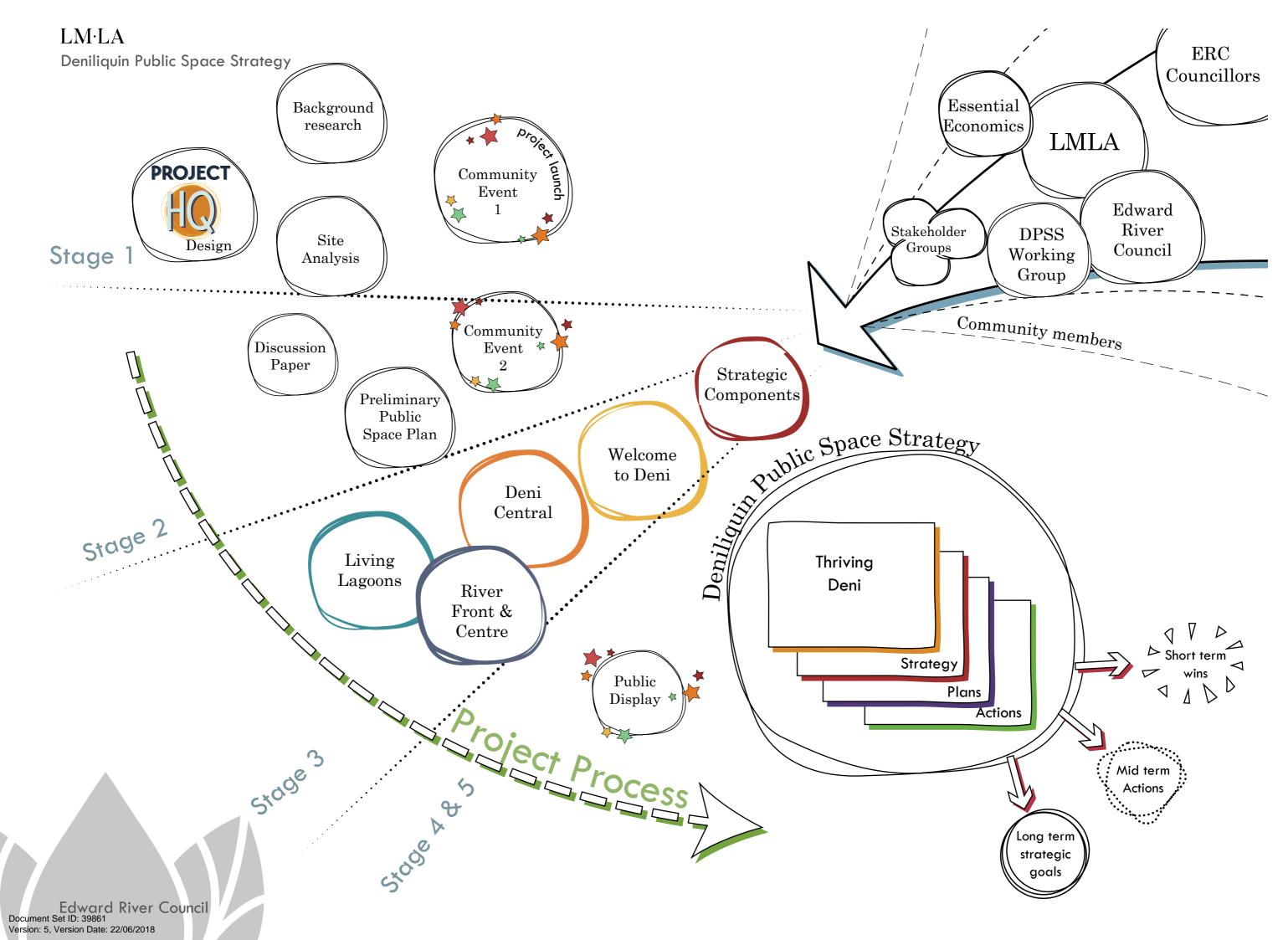
a framework of strategic components integrates with current and future

• the draft report included outlines for future work, public space plans and

• the final Deniliquin Public Space Strategy incorporates ERC, community and stakeholder feedback on the plans, opportunities, precedent examples, outlines for future work and strategic guidelines

• the implementation program is being developed in collaboration with ERC and provides an outline of tasks, timeframes and priorities

the implementation program has been designed as a living document for ERC to update, amend and add to in conjunction with Council budgets



LM·LA Deniliquin Public Space Strategy Community Involvement

Community driven outcomes

Community input has been central to the DPSS project and a wide range of engagement methods have been used, including:

- Project HQ a pop up shop in Napier Street, regularly staffed by ERC. The shop included a wide range of engagement material with many opportunities for community members to contribute to the discussion and was very well used
- An online survey (Survey Monkey) was set up and was well used by community members. Some of the responses received included detailed and in depth comments.
- ERC set up a dedicated webpage (OurSay) and project components were accessible to the public for downloading and comment
- Community input and project guidance was directed through the Working Group members and ERC staff
- · Public Events were held for community members to talk to the project team directly
- Workshops with key stakeholder groups were held and their input has been important to the project
- + Over 325 comments were received

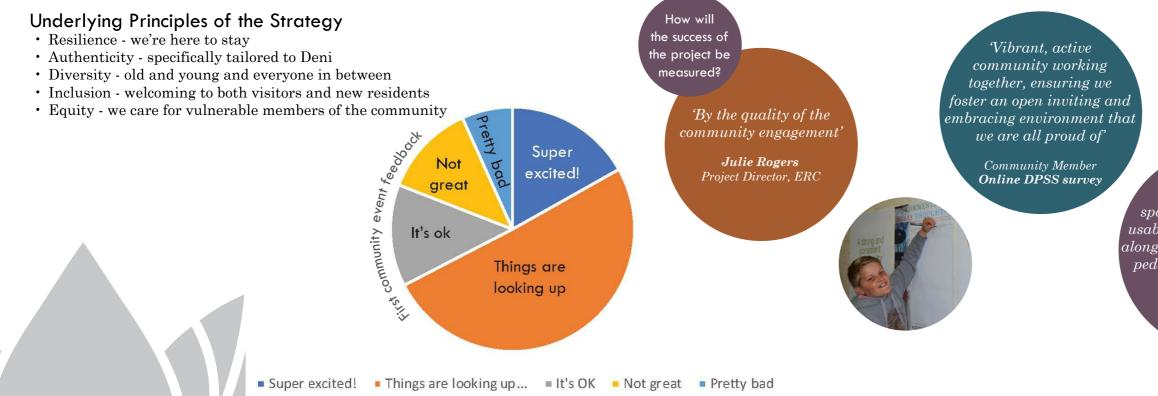
Community feedback and input has been extensive, with consistent themes clear from the early stages of the project. Overall, community members responded very positively to the invitation from ERC and the project team to contribute their thoughts, hopes and concerns. They saw this project as a positive sign of an inclusive approach from their new Council and many of them contributed extensive and thoughtful suggestions. They often struggled to acknowledge the broader economic and social challenges Deni is facing, but their resilience was clear. Only 8 comments received could be described as negative. All other comments focused on positive suggestions to improve the town or told us what they value about Deniliquin / the region more broadly (98%).

Based on community input, detailed analysis of the comments received and input from ERC, a consistent set of underlying principles were developed for the DPSS project. These principles inform both the strategic components and the plans.















We need to value the natural environment [...] both throughout the town and by the river'

> Community Member **Online DPSS survey**

'I would like to see great public space facilities to enjoy, usable spaces and facilities along the Edward River, and pedestrian links to public spaces'

> Community Member **Online DPSS survey**

Action Plan Getting things done

Actions and implementation

This project integrates an overall Vision for Deni, a series of Core Principles and economic, social and environmental Strategic Directions with Plans for the Riverfront, CBD, Living Lagoons and Town Entries. Community and ERC input have been incorporated into the development of the strategy and each of the plans.

A detailed Action Plan accompanies this Report and has been provided in spreadsheet format. Project actions have been divided into three categories:

1. 'Simple things that can be done straight away'

These actions include simple initiatives that would be easy to achieve. Implementing these (where appropriate) demonstrates that project outcomes are directly driven by community aspirations. It would also ensure that the positive momentum of the DPSS project is maintained while site surveying and planning of larger projects is undertaken.

2. 'Small scale shovel ready'

This Report includes concept plans, diagrams and project outlines for many smaller scale projects. Some of these are components of the Riverfront, CBD, Living Lagoons and Town Entries Plans. In other cases, future planning is needed before undertaking works to ensure that the funding available is used to deliver good value for money.

3. 'Longer term projects'

These projects are encapsulated in the Riverfront, CBD, Living Lagoons and Town Entries Plans. There are also likely to be other projects which are outside of the scope of the DPSS project. The Action Plan spreadsheet provides a framework for incorporating future projects and identifying priorities.

The DPSS Action Plan provides a resource for Edward River Council which is flexible and adaptive. It can be updated and altered as project priorities are reviewed and funding opportunities arise.

Edward River Council Document Set ID: 39861 Version: 5, Version Date: 22/06/2018 A regional hub for arts and culture excellence. Vibrant community engagement economic development'

> Community Member **Project HQ survey**

Strategic Directions Guidance for future projects

Economic, Social & Environmental Strategic Directions

Edward River Council is a recently amalgamated Council and further strategic and policy work is needed to

support staff in delivering good project outcomes. The Strategic Directions in this project have been developed to:

- assist ERC staff while further strategic and policy work is completed
- provide a framework to respond to community input received during the DPSS
- provide guidance for future projects (both within and outside of the DPSS)
- · integrate economic, social and environmental issues

The analysis and outcomes have been developed for Deniliquin specifically and in response to the 'Thriving Deni' vision for the future.

Edward River Council Document Set ID: 39861 Version: 5, Version Date: 22/06/2018

LM·LA Deniliquin Public Space Strategy Economic Development

Strategic Direction - economic context overview - opportunities for integration

Overall

Much of the feedback received on this project highlighted the community's desire to ensure Deniliquin's public spaces are better presented. Reinvention of public spaces can be a catalyst for renewal and building economic vibrancy. Making streets and town centres better for walking and cycling also makes good business sense - see Good for Business for further information.

Deniliquin has much more to offer than it currently shows. Uncovering the hidden gems - which already exist - needs some 'cutting and polishing' to make them shine. Efforts need to focus on both a great place to live as well as a great place to visit.

Tourism - river, lagoons and parks

Deniliquin's relationship with the Edward River is a key asset which will be strengthened with the development of the future Riverfront Masterplan. There are significant opportunities for Deniliquin to tap into the Murray River tourism market by offering an authentic, low key river experience, without the crowds.

Encouraging regional tourism in Australia relies on a clear point of difference. There is a growing trend towards creating more memorable and authentic experiences rather than competing to offer more facilities. Deniliquin is well placed to focus on this market with *real people, real stories* and genuine human connections. This approach consciously focuses on an antithesis to the 'disneyland / austar', type product offering.

Heritage

The stories, history, building and artefacts of both the region and the town of Deniliquin are important to the local community and they offer opportunities to enrich the experience of visitors. Heritage which is well presented contributes to a modern economy.

The villages of Blighty, Booroorban, Conargo, Mayrung, Pretty Pine and Wanganella all have unique stories, history and landscapes which contribute to the experience of Deniliquin and vice versa.

The Peppin Centre holds stories of national and even international importance but they need to be displayed and presented in a more contemporary way to engage a modern audience. Good curation, graphic design & digital content development are needed.

Deniliquin has many iconic buildings which are underutilised and falling into disrepair. The loss of these buildings would undermine the whole town economically, socially and environmentally.

Wayfinding and interpretation

Good wayfinding and interpretation require much more than signage. To make people feel welcome, places need to be instinctively easy to navigate, with signs only included at key locations - moments of decision or to tell a particular story relevant to the site. Access to great information - with depth of content, point of difference and active links - is needed on the web before visitors even arrive in town.

Like most regional towns in Australia, Deniliquin's current online presence fails to adequately showcase what the region really has to offer. Many of the assets exist already, but it is critical to tell Deni's story well, both online and on site. Acknowledgement of the Wamba Wamba and Perrepa Perrapa peoples' connection to this region offers a first step in building more collaborative relationships, fostering community pride and potentially attracting an international tourism market. Sharing the region's significant contribution to the global wool market and the history of No. 7 S.F.T.S.. at the Aerodrome also offer great opportunities to attract wide audiences if framed and presented in a contemporary manner. Refer to the Telling Deni's Story section in this Report for further information and guidance.

lssue/Challenge

Economically, Deniliquin has been hit by several challenges over the last five to ten years. These have included changes to water availability, with the full social and economic impacts in the Deniliquin area now starting to become much more apparent.

Many existing businesses are caught in a competitive mindset - easy to miss opportunities to develop co-operative initiatives, seeing online shopping as a threat rather offering an alternative which focuses on the human connection in the choices people make in the purchasing decisions.

Tourism in Deniliquin has tended to focus on the Deni Ute Muster, waterskiing / speedboating and golfing. This has created a perception that Deniliquin has a limited product to offer visitors. While these are important markets to support, fostering a wider appreciation of all of the other opportunities the town and region offer is needed.

Although Deniliquin has some great assets, wayfinding, interpretation and pedestrian / cyclist connections are limited and visitors often leave town without really discovering what the town has to offer.

Many of the existing heritage buildings are vacant or underutilised. This contributes to poor economic and social outcomes for the town and results in buildings which gradually deteriorate.

Edward River Council Document Set ID: 39861 Version: 5, Version Date: 22/06/2018







Low impact and nature based recreation opportunities



Cycle touring opportunities



Connected tracks and trails (Images sourced from the web)



Pottinger Park interpretive signs - LMLA 2017

WELCO



Low impact and nature based recreation opportunities



Presenting a town well to attract more visitors requires an integrated and well resolved interpretive strategy which uses a range of media to engage a diverse audience.

LM·LA Deniliquin Public Space Strategy

Outcomes Needed

- More synergy and collaboration, particularly between businesses
- Big projects present big opportunities but the importance of fine grain opportunities which already exist and just need some work / investment / resources also offer potential for significant contribution, particularly if synergies between projects can be integrated and developed
- A clear point of difference based on the authenticity of Deniliquin
- · Better integration between Deniliquin and the villages of Edward River Council
- Better use and presentation of existing buildings (where appropriate)

Actions/Future Direction

- Integrate the Core Principles and opportunities identified in the DPSS with the future Edward River Economic Development Strategy
- Review the existing Village Masterplans for Booroorban, Blighty, Conargo, Mayrung, Pretty Pine and Wanganella. Update the Masterplans to acknowledge works which have already been completed and to integrate with the outcomes of the DPSS
- Develop a Wayfinding & Interpretive Strategy which integrates web content and on site (directional and interpretive) components and is tailored for Deniliquin specifically
- Integrate future tourism initiatives with No 7 SFTS Deni Aerodrome project
- Continue to support existing recreational uses like waterskiing in appropriate zones. Foster and promote low impact activities such as kayaking, canoeing, cycling, mountain biking, bushwalking and birdwatching
- Update Peppin Centre displays and link to excellent online content
- In collaboration with the Deniliquin Business Chamber, explore opportunities for appropriate adaptive reuse opportunities of existing buildings particularly those which already contribute to the cultural heritage of the town







Conargo Hotel, 2010 - photo by Sally Wright





Wirraway at No. 7 S.F.T.S. Deniliquin Aerodrome

A shared history - 'Australian Eleven' with scar tree at Wanganella



Conargo Village Masterplans - 2014 LMLA

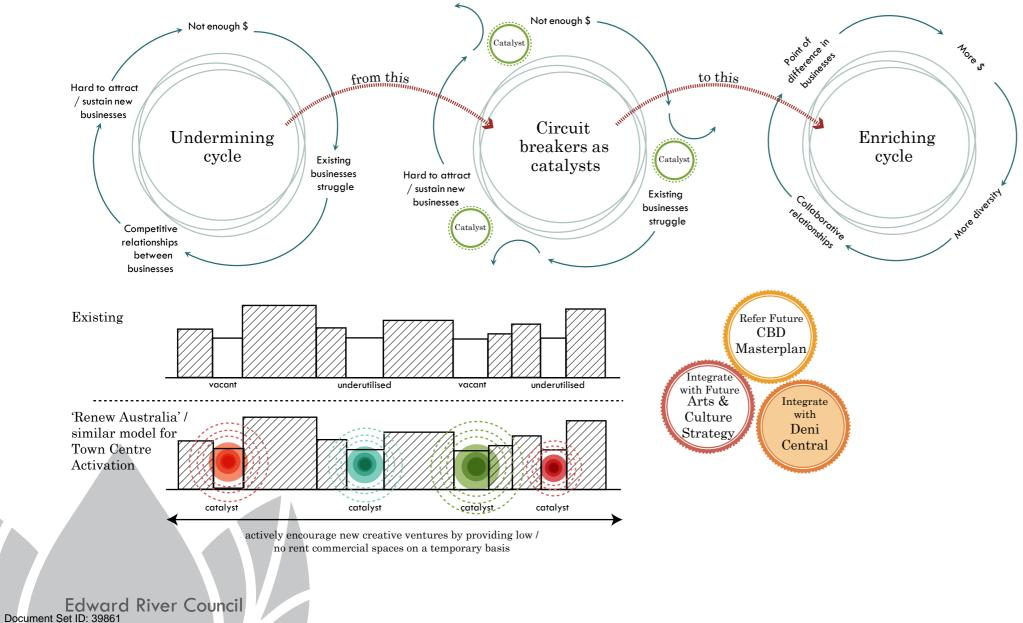
LM·LA Deniliquin Public Space Strategy Economic Development

Supporting new and existing businesses

Changing the status quo or arresting gradual decline requires an integrated approach, community commitment and a willingness to experiment. Part of the solution lies in finding the right specific catalysts to move from an undermining cycle to an enriching one. Catalysts are interventions that bring new economic vibrancy and / or change the way people see and use spaces.

Examples for Deniliquin could include:

- Streetscape upgrade careful placement of shady rest areas near underutilised buildings
- An event / program of activities which bring new energy to a particular part of town and help people to see new opportunities / ways of looking at things
- A 'Renew Australia' type initiative that offers low start-up costs to a young entrepreneur / artist / creative maker
- Collaborative marketing a number of different and complementary businesses join together in developing a marketing package
- Facilitating / offering small grants for painting, new signage, fencing or landscaping
- Investigating opportunities to start a business incubator space in Deniliquin's CBD with shared spaces, mentoring and low rent to support start-up businesses



Version: 5, Version Date: 22/06/2018







Adaptive re-use of buildings - studio spaces, pop up shops and exhibitions



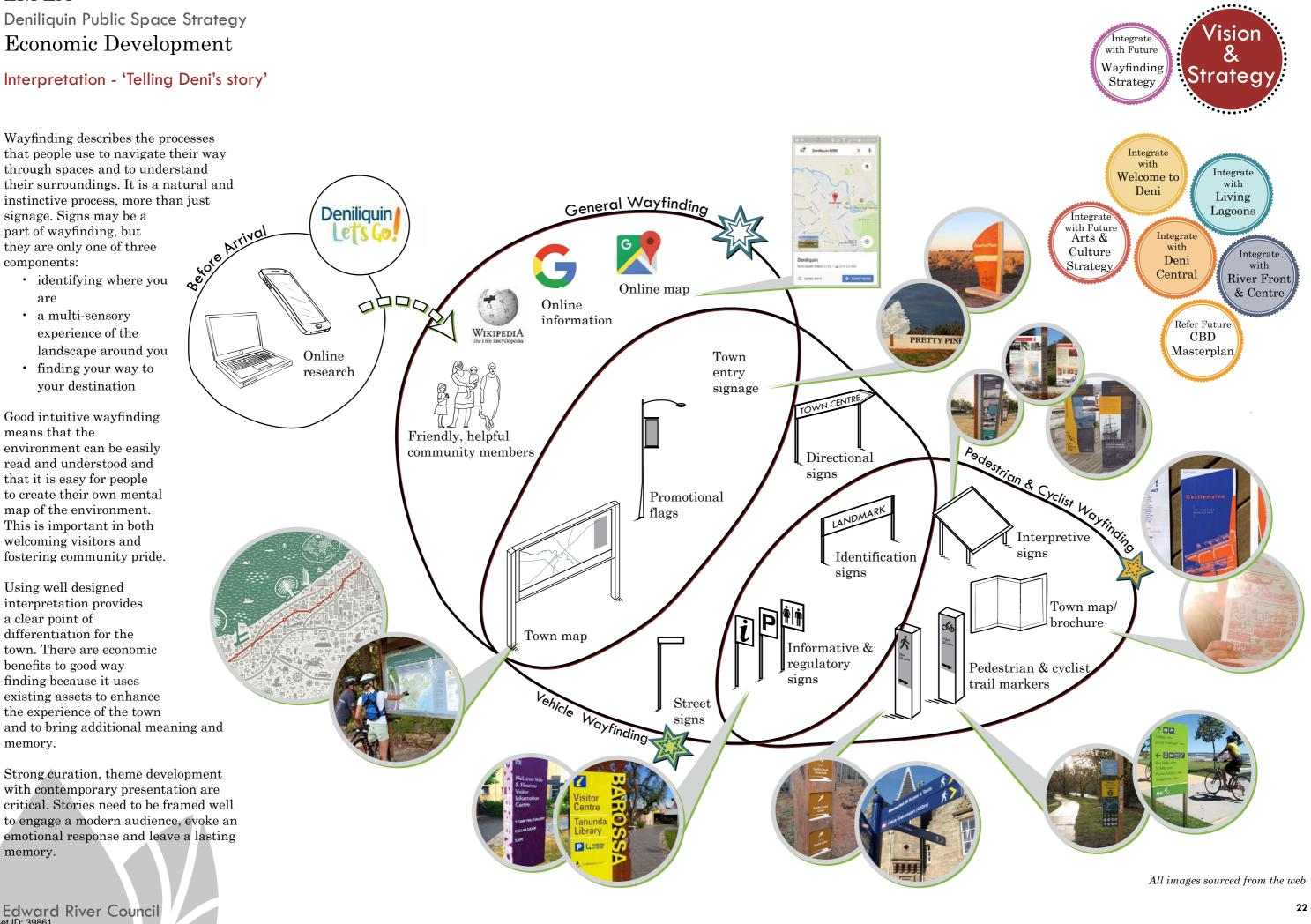
The Mill - Castlemaine



Renew Newcastle



LM·LA **Deniliquin Public Space Strategy Economic Development**



Document Set ID: 39861 Version: 5, Version Date: 22/06/2018

LM·LA Deniliquin Public Space Strategy Social & community development

Strategic Direction - Social

Overall

Good public places foster social inclusion and promote physical activity. This enhances health, wellbeing and social connection outcomes. This approach will strengthen community resilience, make Deniliquin an even better place to live and a more attractive place to visit.

Deniliquin is blessed with close proximity to the Edward River and the surrounding natural environment. The proposed Riverfront Masterplan will help to improve access, connections to the CBD and the public spaces along the Riverfront. The Lagoon system already offers access to nature in a park setting. In the future, it will offer more opportunities for social engagement, access to wetland areas and off road pedestrian and cyclist connections.

Good public spaces have many benefits:

- *Access for all abilities* ensures they can be used by as many people as possible
- Improve mental health outcomes through connection each other and to nature
- Encourage active ageing
- Help to ensure young people feel safe and valued
- Provide great play opportunities for all ages and abilities
- Build social capacity building
- Support community development initiatives

Arts and culture - acknowledge the past, embrace the future

Many of the project feedback responses from community members highlighted the need to 'tell Deni's story', improve facilities for public events and displays and generally promote arts and culture in the region. Edward River Council is developing an Arts & Culture Strategy which will integrate with the outcomes of the DPSS. There are many opportunities to enhance the public places of Deniliquin by integrating them with the Arts & Culture Strategy. This could include an art / sculpture trail linking various sites and buildings, interpretation and story telling opportunities and more events in public spaces.

lssue/Challenge

Like many Australian country towns, volunteer burnout is evident and local skill building to develop more resilience in a changing economic, social and environmental is needed.

Deniliquin has a relatively high level of social and economic disadvantage compared to other regional towns and NSW in general. This isn't helped by the tired and dated feeling of the existing public spaces.

Edward River Council Document Set ID: 39861 Version: 5, Version Date: 22/06/2018 There is currently limited integration between Edward River Council and existing programs with other organisations, such as Interreach. This limits the opportunities to dovetail resources and improve efficiencies.

Funding and resources to the Deniliquin area in general have been severely constrained in recent decades. This has improved with recent funding announcements however, the years of underinvestment have impacted on public places, infrastructure and local policy development.

Like many regional towns, Deniliquin struggles to provide opportunities for young people. Those who are left in town are often marginalised and the public spaces do little to ensure they feel welcome and valued.

Compared to the rest of the state, Deniliquin's average age is significantly older. Most of the public areas currently fail to provide adequate *access for all abilities*.



Beyond Blue to Green: The benefits of contact with nature for mental health and well-being The range of psychological benefits for people who visit green, open spaces is vast and includes improved mood, lower levels of anxiety, lower stress levels, lower levels of depression and increased physical activity. Participating in health-promoting group activities such as hiking, physical activities and gardening also has a range of benefits for health and well-being.

People who perceive their neighbourhoods as less green have a lower likelihood of good physical and mental health; those with less access to private or shared gardens experience higher levels of stress and are more likely to be overweight; and those living in areas with few green spaces have higher morbidity levels for a number of diseases, including anxiety and depression...

For children, research shows that close proximity to green spaces is clearly associated with reduced prevalence of depression, anxiety and other health problems. Many researchers believe that outdoor play has long-term benefits for physical, social, emotional and cognitive development and fosters a sense of identity, feelings of autonomy, psychological resilience and healthy behaviours. Additionally, children who experience high levels of contact with nature have higher levels of selfworth and higher cognitive function.

For young people with serious substance abuse issues and/or mental health disorders, horticulture therapy programs have a range of benefits including lower anxiety and depression levels, decreased illegal activity and drug use, and higher self-esteem. Being involved with nature in a detention setting increases self-pride, a sense of belonging, cooperation and social skills.

Older people are more likely to report a high or very high level of psychological distress than younger people. However, areas with natural landscaping, green neighbourhood meeting places, group-based nature activities such as walking, and shared gardens for the elderly can facilitate social contact, which has been shown to reduce the risk of developing chronic diseases such as depression and cardiovascular disease.

LM·LA **Deniliquin Public Space Strategy**

Outcomes Needed

- Better access for all abilities in public spaces and buildings
- More uses for existing public spaces
- · Actively using public spaces to improve resilience and social cohesion
- Better integration with existing programs and organisations
- · Focusing first on the needs of vulnerable members of the community particularly old and young - results in better outcomes for everyone

Actions/Future Direction

- · Undertake an audit of all public parks, footpaths and other public spaces to identify mobility and access challenges
- Identify opportunities to integrate ERC community development initiatives and projects with existing programs
- The future projects, such as the Riverfront Masterplan, the CBD Masterplan and the Arts & Culture Strategy present opportunities to lead by example with good public space outcomes.
- Ensure all future public spaces and buildings provide access for all *abilities* as a core design consideration
- · Gradually, but consistently, improve existing public spaces and buildings with access for all abilities as funding becomes available
- Create some park areas in key locations in Deniliquin which focus specifically on the needs of teenagers and young people by involving them directly in the design, creating great places to hang out safely and providing free WiFi access
- Develop a Play Strategy which supports young and old, and everyone in between. This should designed to suit available resources and provide well resolved options to significantly enhance the range and play experiences available in Deniliquin.

Edward River Council Version: 5, Version Date: 22/06/2018







Active ageing facilities, events and classes including bocce and tai chi in the park



Long table lunches and events in parks









Spaces for young people to hang out All images sourced from the web

LM·LA Deniliquin Public Space Strategy Environment - natural & built

Strategic Direction - Environmental

Overall

Deniliquin has good natural assets including the Edward River, the Lagoon system, the Murray Regional Park, the Beach to Beach Walk and Island Sanctuary. The town also has a really well laid out street grid which facilitates walking and cycling, a number of significant heritage buildings and largely intact verandah walkways.

Overall however, the public spaces are rundown and do not support Deniliquin as great place to live or to visit. The plans, sections, diagrams and guidelines in this Report provide a strategy to improve both the natural and built environment in Deniliquin.

Town Approaches

Refer to the Welcome to Deni section in this Report for further information and guidance. This section also provides strategic guidance and direction for the future Street Tree Masterplan which should be developed specifically for Deniliquin and underpinned by Urban Forest Strategy principles.

Central Business District

Refer to the Deni Central section in this Report for further information and guidance. These plans also provide strategic guidance and direction for the future CBD Masterplan.

River

Refer to the River Front & Centre section in this Report for further information and guidance. These plans also provide strategic guidance and direction for the future Riverfront Masterplan.

Lagoons & Parks

Refer to the Living Lagoons section in this Report for further information and guidance.

Toilets

Refer to the Public Toilet Assessment and Review section in this Report for further information and guidance.

Street furniture

Refer to the Furniture Style Guide section in this Report for further information and guidance.

Parking

Refer to the Deni Central section in this Report for further information and guidance.

Wayfinding and Interpretation

Refer the Telling Deni's Story section in this Report for further information and guidance.

lssue/Challenge

Deniliquin's natural assets are undervalued and generally not well known outside of the local region. Resources for care and maintenance are limited and it's difficult to adequately manage the impact of recreational activities such as four wheel driving and speed boating on the natural environment.

More investment is needed to care for existing buildings. There has been some adaptive reuse of old buildings but measures have often been insensitive to the aesthetics of the heritage buildings and / or poorly resolved design outcomes.

Deniliquin's streets are dominated by vehicle needs, rather than encouraging pedestrians and cyclists. Meeting the needs vehicles will remain important, but the balance needs to shift to provide better streets for people. This is likely to result in:

- · better business outcomes for CBD shops
- · improved health benefits for the community
- more social cohesion
- · a more welcoming experience for visitors

Outcomes Needed

- · Appropriate adaptive reuse of old buildings
- · Better shared public spaces and facilities
- A town that actively welcomes visitors and new residents

Actions/Future Direction

- · Undertake a Public Toilet Assessment & Review
- Prepare a Street Tree Masterplan
- Include a Furniture Style Guide in the CBD Masterplan
- Incorporate modest infrastructure improvements in key public spaces to facilitate events
- Undertake a Crime Prevention Through Environmental Design (CPTED) Review of existing public facilities

Edward River Council Document Set ID: 39861 Version: 5, Version Date: 22/06/2018





Access for all abilities



Generous, shady footpaths linking existing assets





Footpaths for arriving safely at school



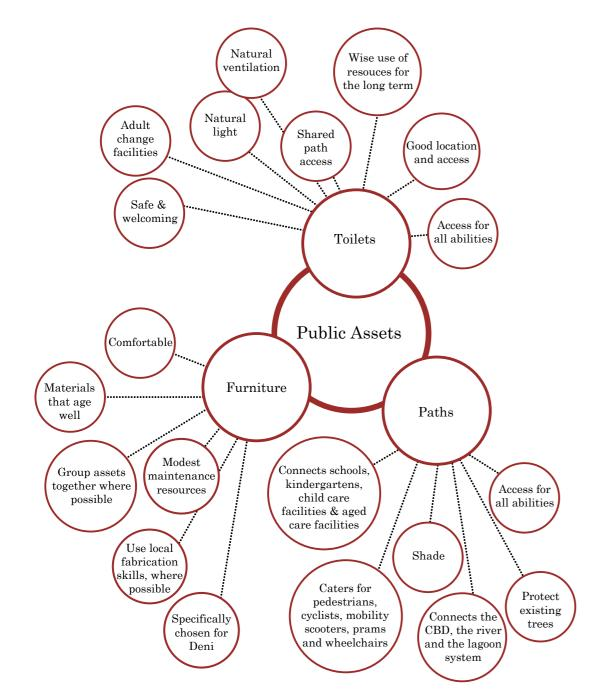
Adaptive reuse of existing building - Ansarada office refurbishment by Those Architects



Adaptive reuse of existing building - Hebrew School by Heritage Victoria

LM·LA Deniliquin Public Space Strategy Environment - natural & built

Public Assets







Landmark Australia

Integrate ntegrate Refer Refer Future Refer Future with Future with Edward River Street Tree CBD Public Deni **Open Space** Masterplan Masterplan Toilet Central Strategy Review

Public Toilet Assessment and Review

Good public toilets not only make good economic sense, they are also an essential element of human dignity and compassion for both residents and visitors. They are expensive components of Council infrastructure with both high capital cost and significant maintenance requirements. Good design doesn't need to cost more, but it is key to ensuring the infrastructure investment is easy to maintain and makes a positive contribution to Deniliquin.

Deniliquin currently has a number of existing public toilets. They are generally well located, but the facilities overall are poor or serviceable at best. A strategic overview of all public toilet facilities is needed to guide the provision of accessible public toilet facilities and associated infrastructure for the future.

The assessment should include:

- preliminary structural and DDA assessments
- consultation local stakeholders and organisations such as Intereach and NSW Police

The review should consider:

- Access for all abilities
- Adult change facilities (consider mobile units which can be used for events)
- Public events
- Crime Prevention Through Environmental Design (CPTED)
- · Breast feeding and family friendly facilities
- Environmentally Sustainable Design (ESD)
- · Adaptive reuse of existing assets where possible
- Staging and priorities

Furniture Style Guide

Street furniture in Deniliquin is generally dated and much of it doesn't comply with current *access for all abilities* standards. The CBD Masterplan should include a Furniture Style Guide which is carefully tailored to suit Deniliquin, appropriate to local skills and resources and integrates the following principles:

- consistent easy to manage and maintain
- contemporary and appropriate to heritage buildings
- creates an impression of a thriving town
- meets contemporary access for all abilities requirements
- comfortable in both summer and winter
- material selection balances maintenance considerations and creates an impression of a town where people are valued and trusted

Edward River Council Document Set ID: 39861 Version: 5, Version Date: 22/06/2018

Tato Architects

Changing Places

Existing examples of poor outcomes





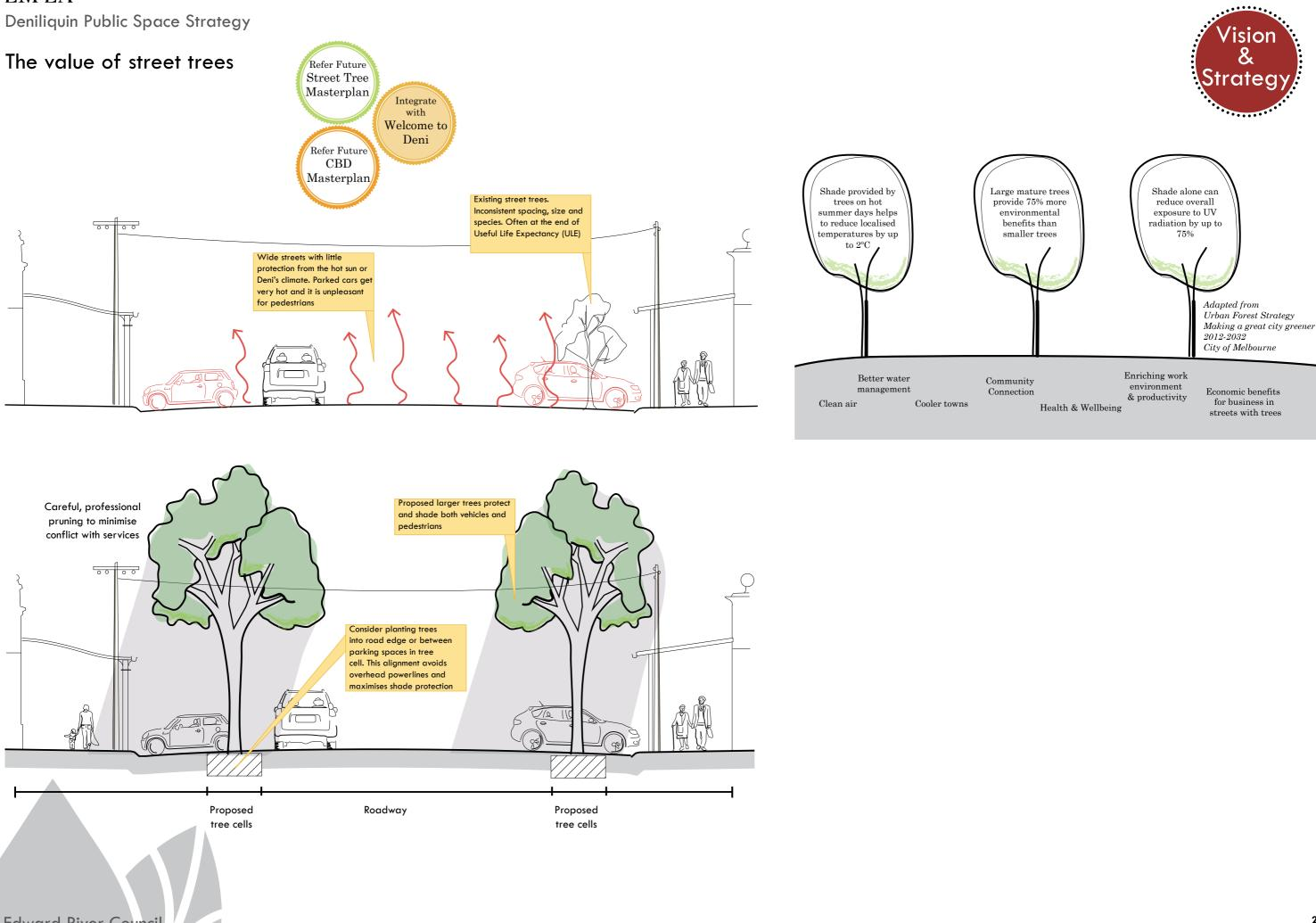


Street furniture precedent examples



 $All \ images \ sourced \ from \ the \ web$

LM·LA



Edward River Council Document Set ID: 39861 Version: 5, Version Date: 22/06/2018

27

LM·LA **Deniliquin Public Space Strategy**

What do you want *Utilise both* to see in the lagoons & sides of the river T would parks? not just one.' Bi-annual day like to see 'Shared bike / pedestrian night festival in Waring Community Member paths, connectivity, themes for us going more Gardens. Lights, lanterns, Project HQ survey each lagoon area. Improved towards eco tourism colour, movement, diversity, incorporating indigenous vater quality, all ability access, celebration in the park, walks about bush tucker, trees (avenues of trees).' cultures.' plants and fish' Community Member Community Member Project HQ survey Community Member Project HQ survey Online DPSS survey 'A cultural facility that tells our stories ie. Indigenous stories, history Waring of irrigation, history of stock Gardens routes, geological historyneed an overhaul. Introduce an art river etc' Upgrade playground / cultural space that would be excellent. Trees promotes our identity. Community Member need revitalizing and in Project HQ survey Improve the 'aged' old museum 'An arts and some cases removed and - re-invent the space and culture hub on new trees planted.' tell our wide regions stores ie the River, somewhere istory irrigation, stock routes, Community Member creative with a great 'vibe Project HQ survey indigenous history etc.' that draws in new people and new families' Community Member 'A thriving, beautiful Project HQ survey Community Member town with easy access 'Deniliquin signs are Online DPSS survey to the river with cafes. great, should be looked restaurants and parks easily after. A stopping area nearby visible and open all weekend. would be great just before town Community Member with rubbish bins and chance to take **Online DPSS survey** photo of / with the signs. People love it especially ute muster time. Deni is a rural town surviving on the Edward River. It should be seen embracing the river, creating a cool How do we share Community Member Project HQ survey Bublic character Strategy Bublic ch and green environment.' the river? Floating down the River walk signs need to river is a main activity be seen. Bollards / a safe 'Shared for all ages in the town. hildren swim area reinstated paths linking Designated / cleared areas at McLeans beach' lagoons together along river where we can get in with Beach to Beach / out, as opposed to climbing Community Member and trails in forest. through sticks.' Project HQ survey Community Member Community Member Project HQ **Project HQ survey** survey

Edward River Council Document Set ID: 39861 Version: 5, Version Date: 22/06/2018

What would help to make the centre of Deni thrive? 'Avenues of trees, shops coming out onto foot path, regular community events in CBD.

> Community Member Project HQ survey

> > Entertainment for visitors to the town so they go away thinking about the town and want to come back and stay another night'

> > > Community Member **Project HQ survey**



28

Hardinge Street Rest Stop - Zoom in

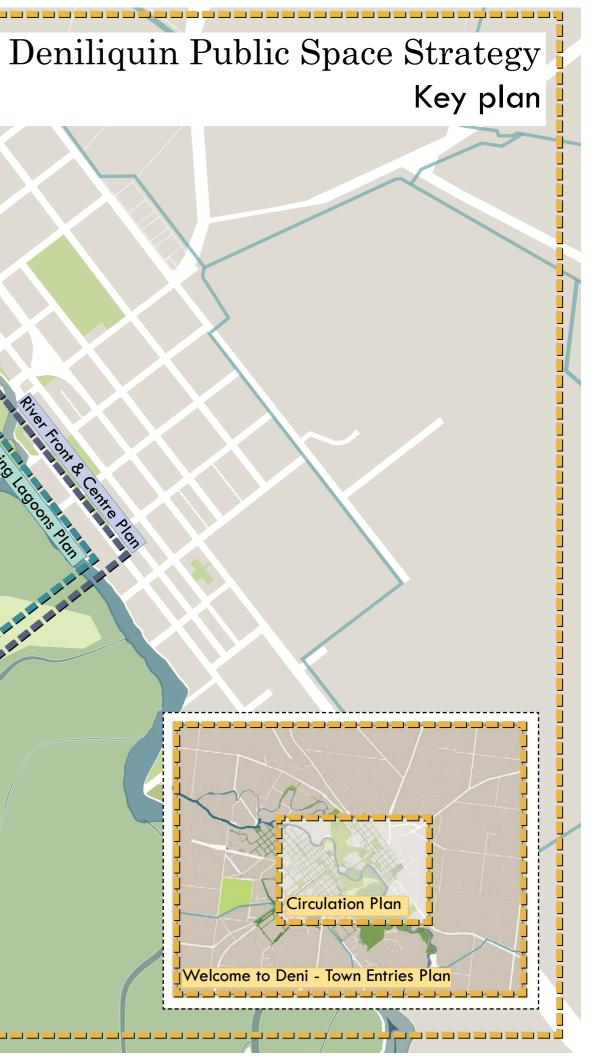
Harrison & Edwar reet - Zoom in

Ochtertyre Street -Sketch Concept Plan

Welcome to Deni - Circulation Plan Crispe Street - Sketch

Document Set ID: 39861 Version: 5, Version Date: 22/06/2018

Concept Plan



LM·LA

Deniliquin Public Space Strategy

Welcome to Deni

Strengths, Weaknesses, Opportunities and Threats



Strengths Weaknesses · Public toilets generally need DDA and CPTED review and Visitor Information Centre combined with Peppin Heritage improvements to make them more welcoming Centre · Davidson Street Rest Stop - generally well presented with enough Crispe Street entry is poor space for large vehicles Multiple signs along highways -> low impact and lack of definition Long Paddock sculptures and information of town entries • Aerodrome - 7 S.F.T.S. • Existing signs are too far from road edge and too far out of town. Laser cut lettering can be difficult to read at times • Few trees Existing tree plantations / shrubs too low for significant impact · Cobb Hwy from Echuca Rest Stop - very limited facilities, map needs to be updated · Limited caravan parking in town when arriving from the south • Hardinge Street appearance Truck parking facilities • North Deni Tennis Courts don't present well at the entrance to town **Opportunities** Threats

- North Tennis Courts underutilised opportunity
- High impact entries Plains to an oasis feeling ...
- Stronger digital presence and content
- Telling Deni's stories well -> economic and social benefits
- New ERC boundary signs
- Improve circulation into and around town for visitors wayfinding and signage
- Significant tree planting
- New entry signs with lighting
- Truck parking with facilities
- · Collaborative approach with other river towns in Australia
- North Deni Tennis Courts opportunities for dovetailing of uses and for a more welcoming town approach

- People not stopping in Deni just passing through
- What makes Deni special is currently unclear regional tourism is particularly competitive market in Australia and needs clear differentiation
- Other river towns in Australia in competition

Vision for the Future

The town entry signs make a statement on the highway which says 'welcome home, we're proud of our town, we encourage you to stop and we're here to stay',

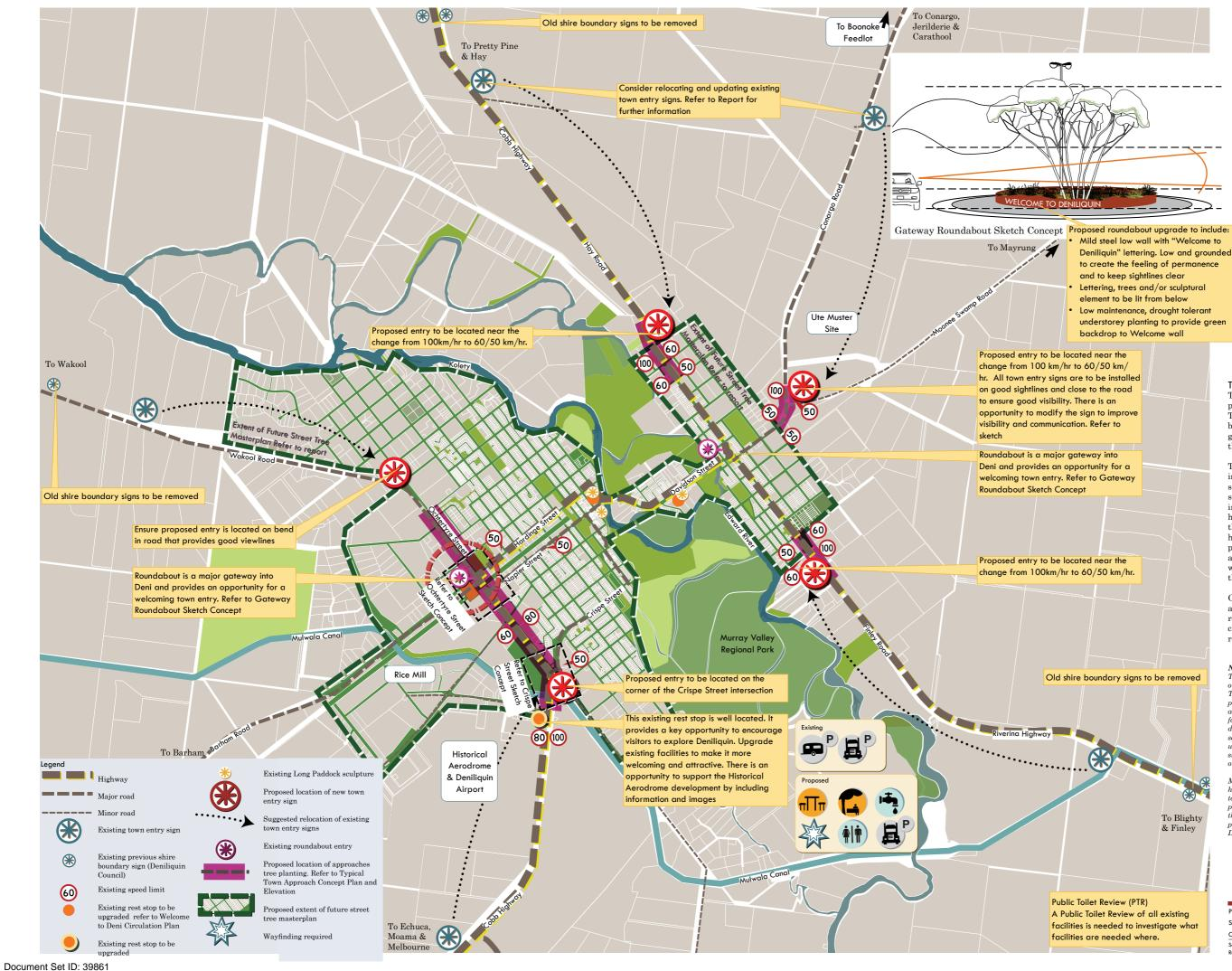
Access into Deniliquin is easy, welcoming and interesting. The town approaches show that this is more than just a service centre. It is an attractive green and leafy town with facilities and options. It is easy to navigate and park with pleasant, shaded walks into the CBD, the Riverfront and the Living Lagoons.

Online information is contemporary, content rich and creates a favourable impression of Deniliquin before you even arrive. Word of mouth is strong and someone has told you it's a great place.

Driving across the Plains, rows of stately Eucalypt trees welcome you to the outskirts of town. Rest stops are conveniently located with enough room for large vehicles, clean and safe facilities. The town map makes you excited to visit. Closer into town, striking town entry signs provide an insight into the identity of Deniliquin, acknowledging the past and looking forward to the future.

An active tree planting program is underway and the Eucalypt trees continue in towards town. Street trees within the residential areas are a diverse combination of natives, deciduous, indigenous and exotic species carefully selected for Deniliquin's climate

The Visitor Information Centre is friendly and informative with up to date information enriched by a small, but contemporary and well curated display of the history of Deniliquin. Visitors leave thinking they'd be happy to live here and tell their friends how welcoming Deni is.



Version: 5, Version Date: 22/06/2018



- Deniliquin" lettering. Low and grounded

Refer Future Street Tree Masterplan

> Integrate with Future Public Toilet Review

Integrate with Future Arts & Culture Strategy

> Integrate with Future Wayfinding Strategy

Town Entries Summary

The current town approaches do not present Deniliquin as well as they could. There are, however, opportunities to better showcase the town as a shady, green oasis on the plains and to celebrate the Edward River environment.

The existing town entry signs include indigenous species planting of shrubs and smaller trees. The signs use a stencil cut style of lettering which references the importance of wool to the region - both historically and as an important part of the current local economy. The planting has generally established well. It not only provides some habitat opportunities but also showcases indigenous species which were once much more commonly found on the plains.

Current RMS regulations generally allow a smaller setback (around 9m from the road edge). Relocate the existing signs closer in to the town centre as close as regulations allow to the road edge.

Note : further work needed

These plans have been prepared as part of an overall strategy for public space in Deniliquin. They show a sketch concept for street tree planting only. They have been prepared using available aerial images and are not intended for construction purposes until further design development work has been completed. Existing service information will be needed prior to undertaking works on site. Confirm all services, site drainage and existing infrastructure before ordering trees or undertaking excavation

Most CBD and residential streets in Deniliquin have overhead powerlines. These are unlikely to be moved underground. Future tree planting plans and project will need to carefully balance the needs of the existing infrustructure and provide more ways to include large tree species in Deniliquin's streets

)EN

Project: Deniliquin Public Space Strategy Sheet: Town Entries Plan Client: Edward River Council



 Scale:
 1:20,000 @ A1
 Designed by:
 LMLA

 Revision:
 .
 Drawn by: GC&CR
 20.03.2018

xisting rest stop is used for sho stops with photo opportunity. The existing road conditions direct drivers out of town from this location. Retain existing facilities as a short top. Provide wayfinding to promote Deni. Wayfinding should include ocation of longer stay parking areas





Roundabout is a major gateway into Deniliquin. Refer to Gateway Roundabout - Sketch Concept

Consider future opportunities for the North Deniliquin Tennis Courts

o access food business on velcoming. Consider

Å Ugrade, in cordance with PTR

Proposed gateway and wayfinding opportunity to direct vehicles to Memorial Drive sporting facilities, golf club and Willoughby's Beach

Proposed gateway to create a stronger sense of arrival into town and a more welcoming town approach with improved wayfinding

Murray Valley Reaional Pa

CBD.

than use the bypass. Consider upgrade to existing roundabout. Gateway opportunity to encourage vehicles to turn into Cressy Stre and enter CBD

Consider upgrade to existing

roundabout. Gateway opportunity to encourage vehicles to enter the CBD rather

posed upgrade to existing

carpark and bus stop/ median

to visitors and provide good

park. Area should be welcoming

walking connections to the CBD.

Gateway and wayfinding opportunity to direct vehicles (especially trucks) along Highway or to suggest entry to town via Napier Street for cars and caravans. Refer to Gateway Roundabout - Sketch Concept

Gateway and wayfinding opportunity to direct vehicles and caravans into town via Vapier Street

Existing public toilet to be upgraded to support rest stops. Toilet should be included in the Public Toilet Review

Tracks and trails network Proposed location of new town entry sign. Refer to Town Entry Sign Sketch Concept

Proposed gateway Existing roundabout feature

olety

Gateway / sense of arrival

∰∥¶

Proposed connection to CBD Upgrade existing carpark for tandard vehicles

Long vehicle parking area Upgrade existing on road general parking to suit long vehicles

Document Set ID: 39861 Version: 5, Version Date: 22/06/2018

Leaend

(50)

Highway

Major road

Existing roundabout

Existing speed limit

Existing rest stop

Wayfinding point required (Maps, signs, town information &

50



Pedestrian Wayfinding point required Town map, pedestrian directional signs, identifying marker, trail markers



ateway and wayfindi opportunity to direct ehicles into town or to ontinue along highway

(*|1

Major gateway with wayfinding

opportunity to direct vehicles and

caravans into town via Crispe Street and

to direct trucks to continue along Highway

Refer to Crispe Street - Sketch Concept

Upgrade the existing Visitor Information Centre /Peppin Centre Display to include a small contemporary and well curated display of the history of Deniliquin

Existing rest stop is well presented and it is easy

other side of road. Toilets could be better presented and more upgrade as part of a Public Toilet Review (PTR). There is an opportunity to improve wayfinding and promote Deni at this rest stop



including possible alternative uses

Murray Valley Regional Park - Mountain **Bike Tracks** The Users Group has begun GPS mapping

the tracks and they plan to have GPS fitted bikes for hire. Some maintenance of the tracks has been undertaken, including raking and clearing of logs. Mapping and signage of approximately 30km of tracks is underway. There are opportunities to foster and support the User Group and their valuable work:

- Link Murray Valley Regional Park plans to future Riverfront Masterplan
- Integrate wayfinding with future Arts & Culture Strategy and tourism initiatives Refer to Edward River Open Space
- Strategy for further information



Project: Deniliquin Public Space Strategy Sheet: Circulation Plan Client: Edward River Council Scale: 1:8,000 @ A1 Designed by: LMLA Pavielon: Drawn by: GC&CR 20.03.2018

Long vehicle parking

facilities are needed where.

Public Toilet Review (PTR)

A Public Toilet Review of all existing facilities is needed to investigate what

Review existing long vehicle parking facilities. Ensure well located, welcoming and convenient spaces are available, with pedestrian connections into the

1 5

Town entry gateways

Review all existing town entry gateways. Consider landscaping, tree planting, art work, signage and interpretation, and possibly roundabouts, to create a more welcoming impression of the town.

LM·LA Deniliquin Public Space Strategy Town Approaches

Street trees

lssue/Challenge

Trees in urban areas can impact on infrastructure and services, create mess and require maintenance. Few people however would choose to live in, or visit, a town without trees. Planting and maintaining trees is a long-term investment with full benefits rarely realised within our own lifetimes.

Deniliquin has benefitted from the tree planting during the Victorian era. Trees planted at this time are now over a hundred years old and many are reaching the end of their Useful Life Expectancy (ULE). Shaded, green town centres create welcoming environments for both residents and visitors and contribute direct economic, social and environmental benefits, particularly for the next generation.

As the climate gets hotter and drier and extreme weather events, such as flooding, become more frequent, tree planting in public places has become both critical and complex. For more information on the health benefits of trees see Protecting human health and safety during severe and extreme heat events - A National Framework, PWC, November 2011. Prepared in collaboration with the Australian Government (through the Department of Climate Change and Energy and Efficiency).

Outcomes Needed

- Plant more trees
- Plant more large trees specifically
- Balance needs of trees and infrastructure

Underlying Principles

Social, economic and environmental benefits of trees in an urban environment

Actions/Future Direction

Develop a Street Tree Masterplan for Deniliquin which:

draws on the research and principles of the Melbourne Urban Forest Strategy to develop a Masterplan which is appropriately scaled and specifically tailored to Deniliquin

Aligned Projects, Strategies & Policies

- DPSS Town Approaches
- Welcome to Deni Circulation Plan





Existing examples of poor outcomes



Nelcome

to Deni

Refer Future Street Tree Masterplan



Precedents

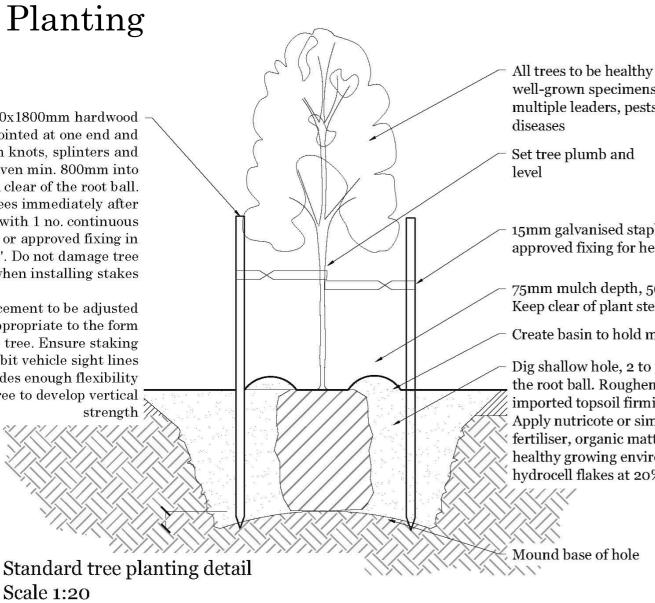


Examples of well planted trees, shaded streetscapes and trees guards which provide space for good trunk and branch development

LM·LA **Deniliquin Public Space Strategy Tree Planting**

4 No. 50x50x1800mm hardwood stakes pointed at one end and free from knots, splinters and cracks. Driven min. 800mm into the ground clear of the root ball. Tie trees immediately after planting with 1 no. continuous hessian tie or approved fixing in 'figure 8'. Do not damage tree roots when installing stakes

Stake placement to be adjusted on site as appropriate to the form of the tree. Ensure staking doesn't inhibit vehicle sight lines and provides enough flexibility for the tree to develop vertical strength



Tree Planting Note:

Trees shown in indicative locations only Ensure trees are planted no closer than;

Scale 1:20

- 3 metres to driveways
- 4 metres to light poles
- 2 metres to a services pit
- 2 metres from service conduit crossing points
- 3 metres to a fire plug
- 2 metres to a domestic service tapping point
- 9 metres from intersections (building lines)

• 2 metres from stormwater outlet points Nature strip trees are not to be placed directly above services or below powerlines.

Edward River Council Document Set ID: 39861 Version: 5, Version Date: 22/06/2018

Proposed

- tree guards with sufficient room for tree to grow and develop / a minimum of 2 sturdy stakes with hessian ties in a figure eight to allow trunk structure to develop
- remove tree guards / stakes once trees have established
- mulch well to the base of each tree, top up regularly and keep clear of trunks reduce moisture loss, weeds and potential whipper snipper / mower damage
- deep water at regular intervals during establishment period, particularly during hot summer months to promote good form and consistent, steady growth
- undertake formative pruning to create clear trunked tree and maintain good sightlines

well-grown specimens free of multiple leaders, pests and

Set tree plumb and

- 15mm galvanised staple or approved fixing for hessian tie
- 75mm mulch depth, 500mm radius Keep clear of plant stem
- Create basin to hold min. 10L of water

Dig shallow hole, 2 to 3 times the width and all tall as the root ball. Roughen the sloping sides. Backfill with imported topsoil firming progressively. Apply nutricote or similar approved slow release fertiliser, organic matter & gypsum as needed to create a healthy growing environment for plants. Incorporate hydrocell flakes at 20% by volume

Mound base of hole



Maintenance notes Soil preparation

- dimension
- - 100mm
 - Sticks and rubbish
 - Material toxic to plants
 - plastic)

Establishment period (first three years)

- Take care not to damage trees during planting
- Do not stake through the rootball
- temperatures
- vears
- Water on top of the rootball
- trunk with good branch structure

Maintenance (after three years)

- · Water less frequently after establishment period. All watering and irrigation is to be carried out in strict accordance with current Water Restrictions. Trees and garden bed areas are to be watered only enough to sustain continuous healthy growth
- good branch structure
- noted on plans
- which may occur as needed

- A healthy growing environment for plants is defined as; an amended existing topsoil that contains 4-8% organic matter; is capable of sustaining vigorous plant growth; contains a typical clay content of 10-30% by mass; complies generally with the typical uses of AS 4419 (2003); is free from unwanted matter such as:
- · Stones, rock and pebbles greater than 10mm measured by longest

· Hard clods or objects greater than 15mm dimension • Roots with a section diameter exceeding 10mm or a length exceeding

- Materials that may pose a danger to human health (e.g. glass, hard
- · Assuming an autumn early winter planting, provide sufficient
- water to support the new trees during the winter period
- · Establishment of the new trees during the spring period for
- the first three (3) years will be critical to ensure healthy root
- development. Provide 200Lt of water (at each watering) twice (2) a
- week during hot spring periods or once a week during normal spring

• Over the summer period water new trees approximately once every ten (10) days to sustain healthy establishment for the first three (3)

- · Continue formative pruning of trees as needed to maintain a clear
- · Continue formative pruning of understorey species to create hedge form and maintain below maximum height noted on plan

- · Continue pruning of trees as needed to maintain a clear trunk with
- · Prune understorey species to maintain below maximum height
- · Replace any dead, damaged or missing plants as needed
- · Top up any soil subsidence or erosion which may occur. Protect planted areas from casual pedestrian traffic and repair any damage
- · All mulched surfaces shall be kept in a clean and tidy condition and be reinstated or topped up as necessary
- · Maintenance works include, but are not limited to; watering, fertilising, aerating, weeding, pest and disease control, staking, replacement of plant materials, replanting, pruning, re-oiling of
- timber components and keeping the site neat and tidy.

LM·LA Deniliquin Public Space Strategy Street Tree Zones



Proposed Street Tree Planting Zones

Comments and input received from community members identified improvements to the town approaches as a high priority for future projects.

Welcoming town approaches are important for many reasons:

- they foster community pride and say 'welcome home' to residents arriving in town
- they are an expression of town identity which provides a window into the unique stories each town has to share
- they are an important first impression for visitors which can encourage them to stop and explore the town
- significant tree planting can create welcoming and memorable boulevards / avenue which can, in time, become a key element of town identity
- roadside tree planting can make a significant contribution to improving the microclimate and reducing the heat island effect of the town

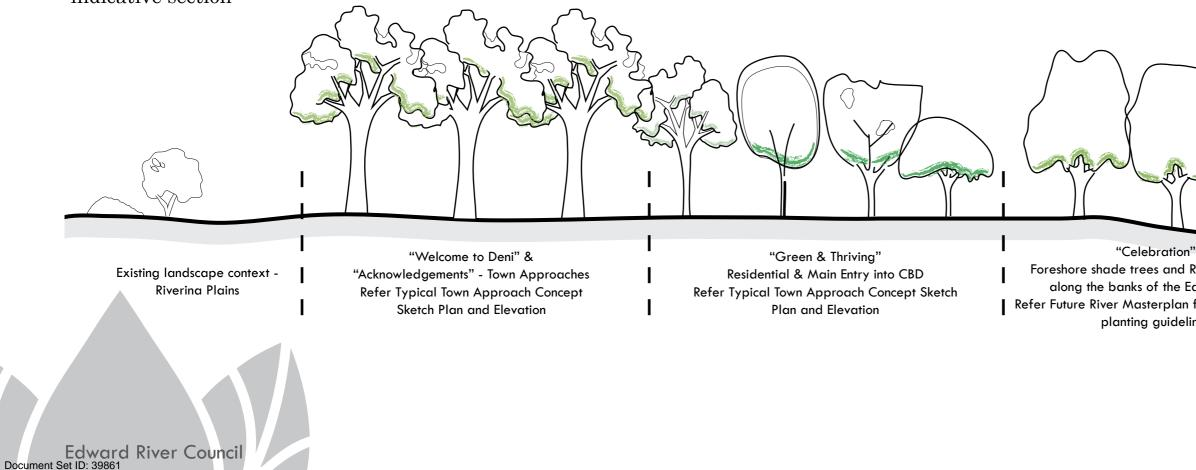
Legend

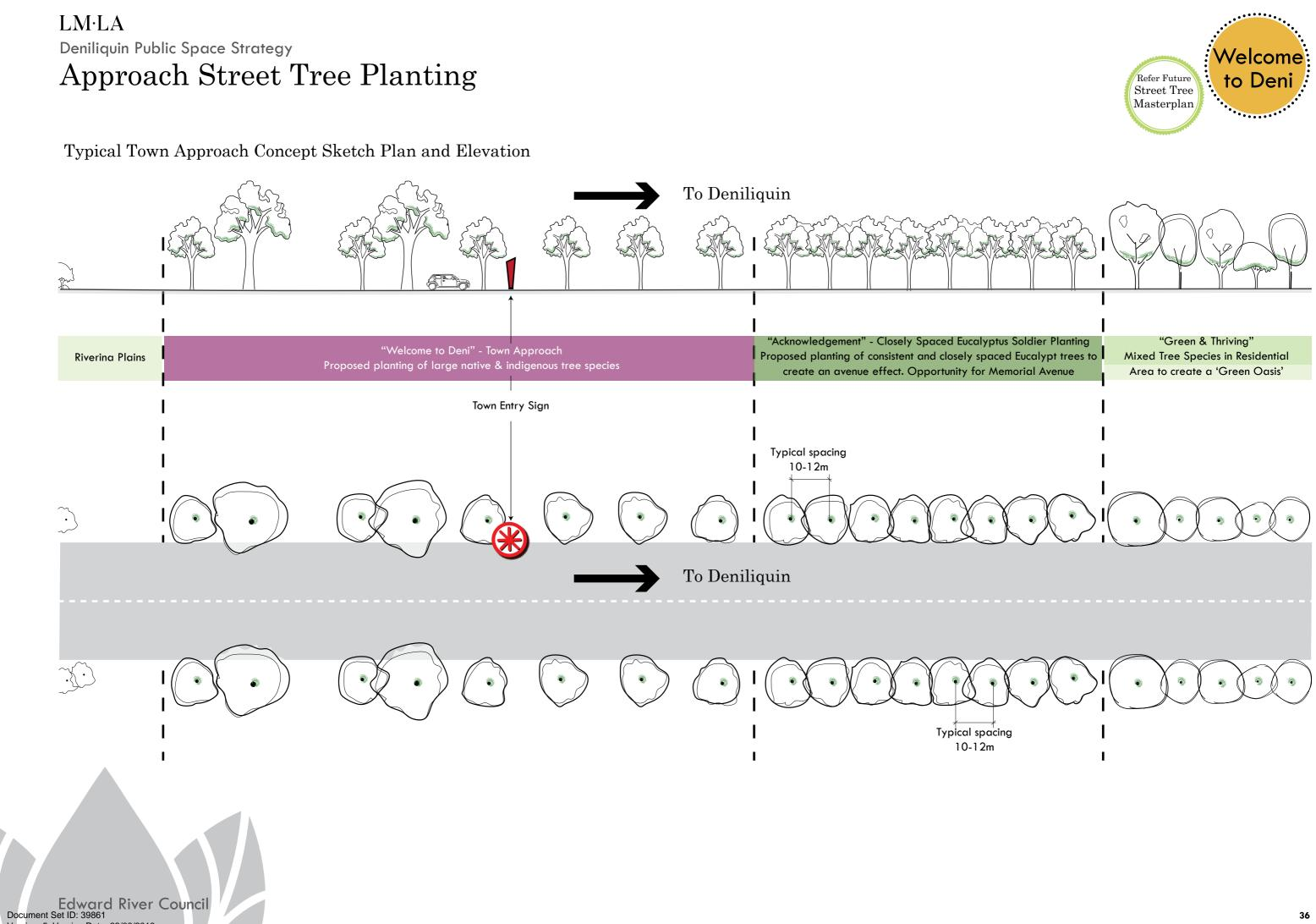




Proposed Street Tree Planting Zones - indicative section

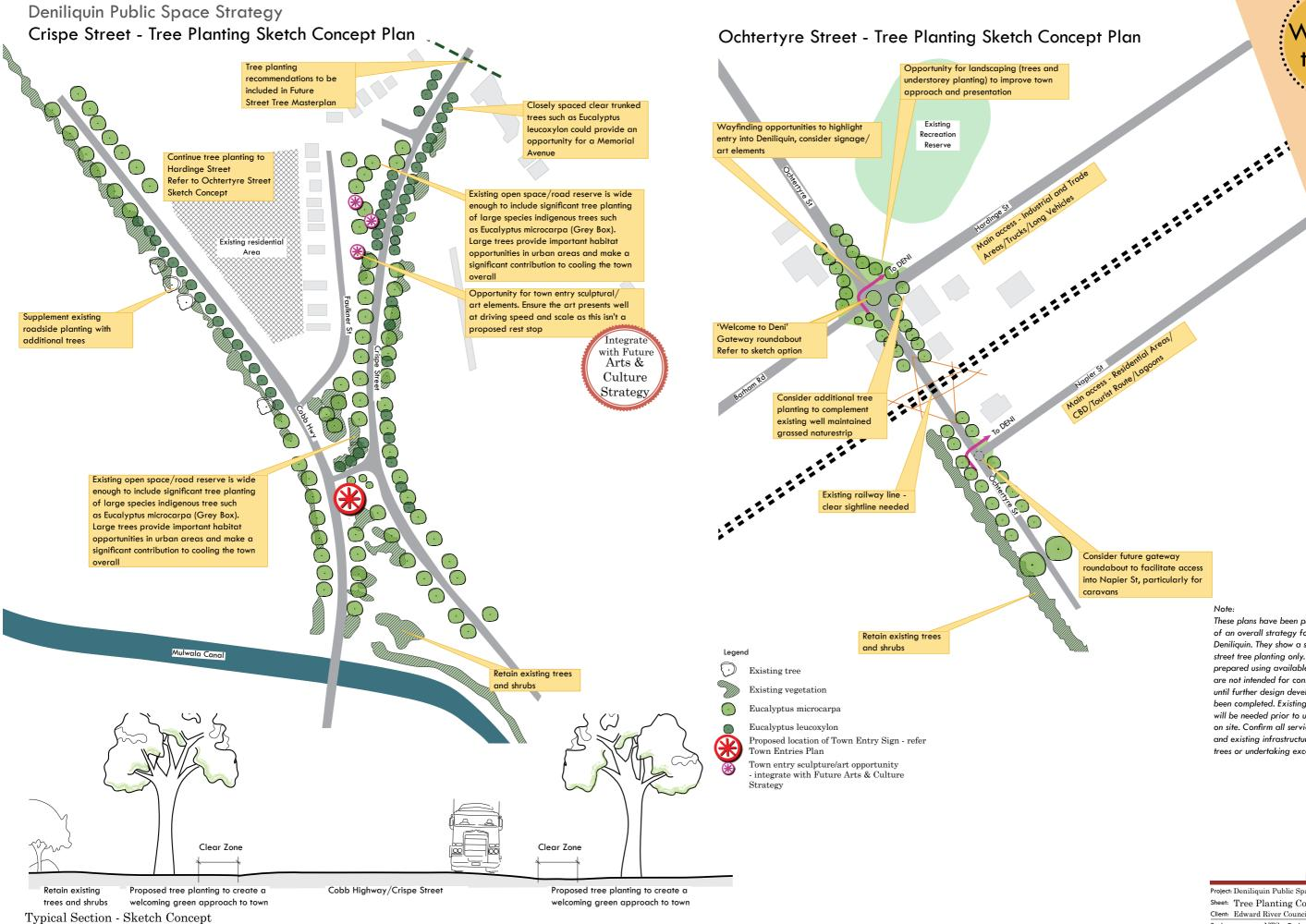
Version: 5, Version Date: 22/06/2018





Version: 5, Version Date: 22/06/2018

LM·LA



Edward River Council Document Set ID: 39861 Version: 5, Version Date: 22/06/2018



Refer Future Street Tree Masterplan

Consider future gateway roundabout to facilitate access into Napier St, particularly for caravans

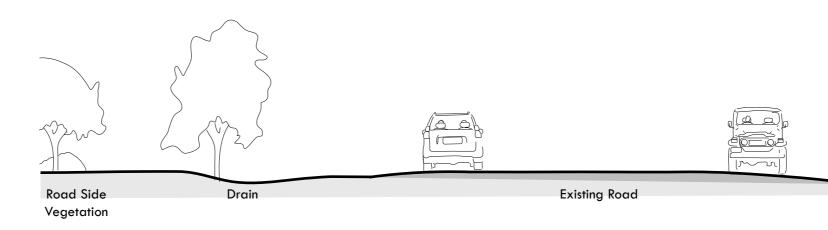
Note:

These plans have been prepared as part of an overall strategy for public space in Deniliquin. They show a sketch concept for street tree planting only. They have been prepared using available aerial images and are not intended for construction purposes until further design development work has been completed. Existing service information will be needed prior to undertaking works on site. Confirm all services, site drainage and existing infrastructure before ordering trees or undertaking excavation.

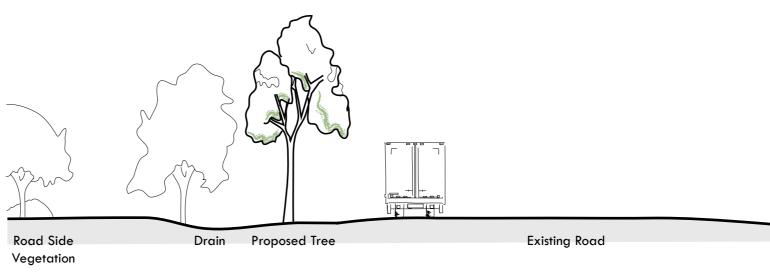


LM·LA Deniliquin Public Space Strategy Highway Planting Sections

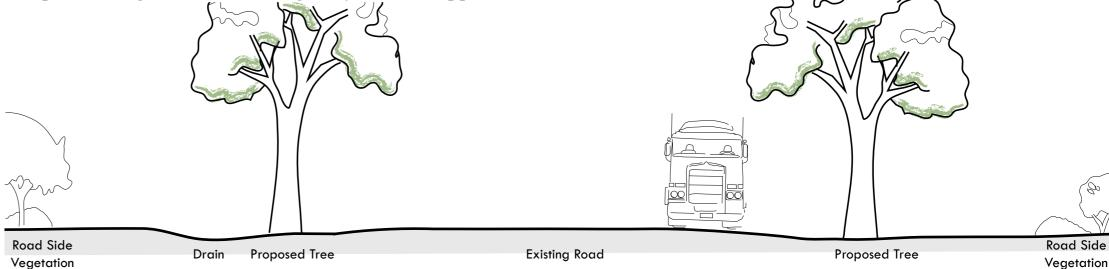
Existing Conditions - Cobb Highway & Main approaches into Deni



Proposed Short Term - Cobb Highway & Main approaches into Deni



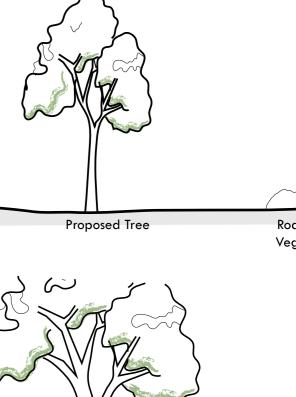
Proposed Long Term - Cobb Highway & Main approaches into Deni







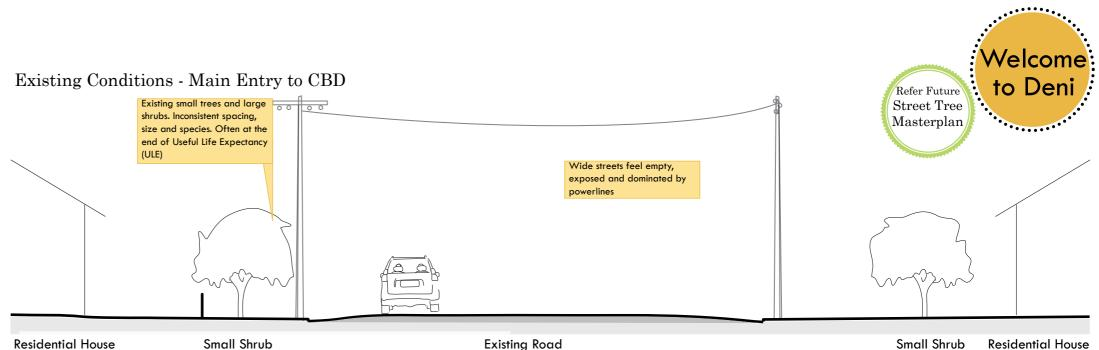
Road Side Vegetation





Vegetation

LM·LA Deniliquin Public Space Strategy **Residential Streets Tree Planting**



Tree Cells

Urban spaces, paved areas and roadways are difficult environments for successful tree establishment, particularly given Deniliquin's hot dry summers and cold winter nights. Streetscape trees need protection from root compaction. They also need air and water to survive and to minimise potential impacts on infrastructure and services. Tree cells are a commercial product available in Australia from various suppliers. They are a relatively expensive capital cost, but simple to install and have consistently demonstrated better outcomes when used in urban areas, particularly in paved environments. Feedback from other regional councils in New South Wales and Victoria has confirmed that using tree cells has improved tree establishment, reduced conflict with services and generally reduced maintenance costs in the medium to long term.

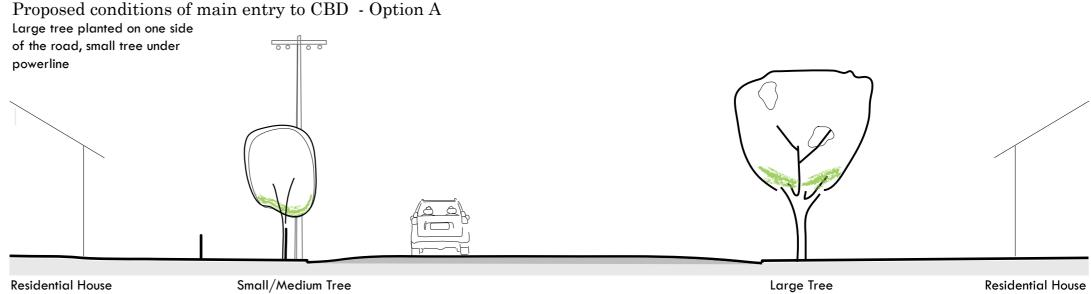
Tree cells are available from :

Citygreen

Enspec

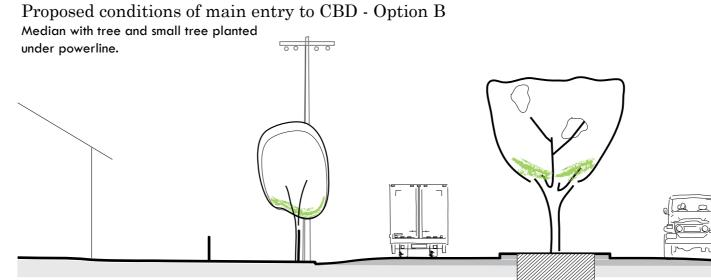


Edward River Council Document Set ID: 39861 Version: 5, Version Date: 22/06/2018



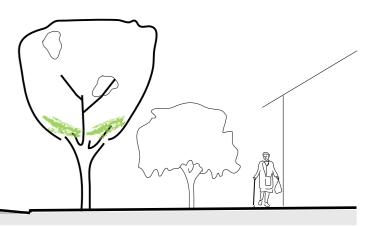
Residential House

under powerline



Small/Medium Tree under powerline

Tree Cell with large Tree

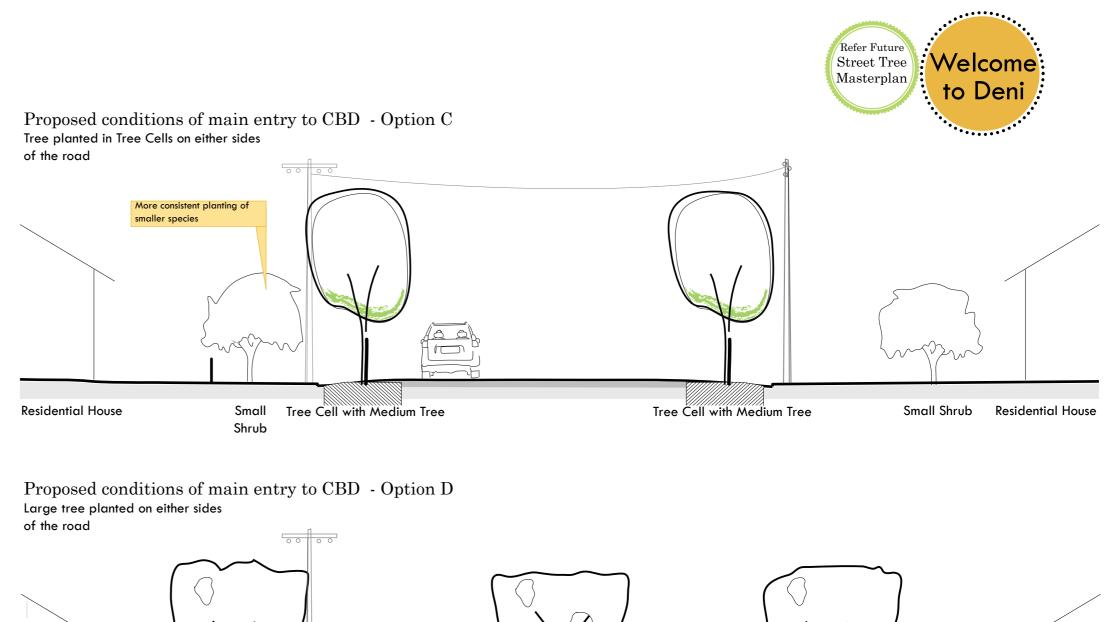


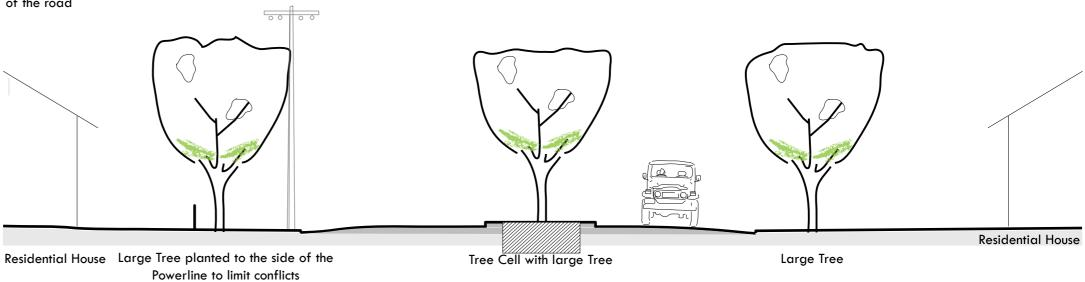
Large Tree

Small Shrub

Residential House

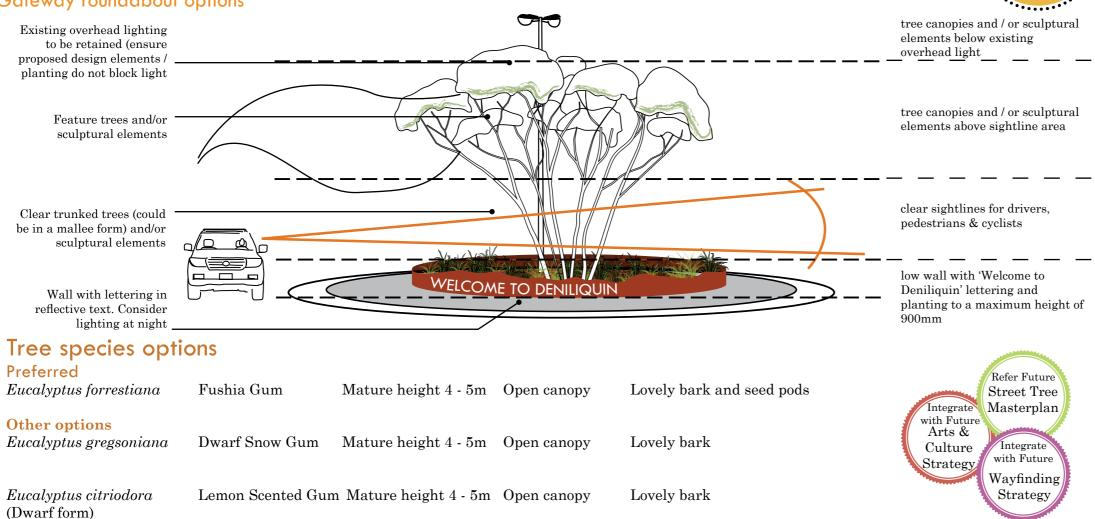
LM·LA Deniliquin Public Space Strategy **Residential Streets** Tree Planting





LM·LA **Deniliquin Public Space Strategy** Gateway Roundabout

Gateway roundabout options



All species options are suited to local conditions and likely to establish well in a roadside planting, providing site preparation has been well done. Encourage natural mallee form rather than single clear trunks.

Town Entry Signage

Design rationale - celebrate the past, embrace the future

Existing town entry signs reference the regions significant wool industry history. There may be opportunities to reuse elements of the existing signs, including the stencil lettering, or develop a new sign concept.

Future design should consider:

- improving the legibility of the existing laser cut lettering
- integrating the natural environment of Deni, including the Edward River and the Plains
- including lighting to improve legibility at night • retaining the historical reference and including some
- contemporary elements to acknowledge both present & future communities



Existing town entries, Edward River & the natural environment of the region





Edward River Council Document Set ID: 39861 Version: 5, Version Date: 22/06/2018

Precedents

........

Velcome

to Deni



Gateway roundabout examples (All images sourced from the web)



Town entry sign precedents

LM·LA

Deniliquin Public Space Strategy

Deni Central

Strengths, Weaknesses, Opportunities and Threats



Strengths

- Proximity to River
- Connection to Lagoon system
- Well set out CBD grid
- Waring Gardens central location
- · Many original verandahs still in existence
- Deniliquin Heritage Conservation Area
- Wide, generous footpaths
- Heritage buildings with significant 'bookend' buildings on key intersections

Weaknesses

- Inconsistent street tree planting
- Inconsistent footpath materials
- Inconsistent and dated street furniture
- A number of vacant buildings
- Lack of diversity of retail and dining options
- Limited trading hours
- Access from Beach to Beach Walk to the CBD
- Vehicle dominated streets
- Pigeons difficult to control -> significant cleaning required
- Parking for long vehicles
- $\bullet \ \ Access \ for \ all \ abilities$

Opportunities

- Improve connection between Waring Gardens and Cressy Street
- New CBD Masterplan
- Footpath dining
- Adaptive re-use of old buildings
- Laneway activation & pedestrian connections
- Wayfinding to guide people to the River, Lagoons & other existing assets
- Town Hall upgrade
- + Initiatives to encourage and support entrepreneurs
- To be a welcoming town centre for old and young and everyone in between
- Possible grants for businesses to re-paint / replace fences / general minor improvements

Threats

- Hot summer climate makes Deni particularly susceptible to 'urban heat island effect'
- Loss of trade to other regional centres
- Competitive relationship with large retail outlets in Hardinge Street
- Inadequate public amenities to support adaptive re-use of old buildings for commercial

Edward River Council Document Set ID: 39861 Version: 5, Version Date: 22/06/2018

Vision for the Future

The town centre is economically and socially vibrant and creates a welcoming 'green and leafy heart'. It is comfortable, safe & easy to walk. The town is friendly and actively welcomes visitors and new residents.

Deniliquin celebrates its relationship with the River on one side and the Living Lagoons on the other. The community honours the past and embraces the future.

CBD buildings are actively used and well cared for, with clean facades and shopfronts. Some old buildings have been repurposed for residential and commercial uses. Ground floor windows are active and 'open for business'.

The town uses the original street layout grid well to provide pedestrian connections and to facilitate walking. CBD streets are well shaded by trees and are not vehicle dominated.

Parking is easy for customers. Off street, long term parking and staff parking areas are shaded, pleasant, safe and well connected to key streets.

Laneways feel safe and inviting and provide convenient pedestrian access between blocks. Cressy Street feels like and extension of the Gardens.

Bench seats provide regular shaded rest areas with consistent furniture which meets *access for all abilities* requirements. Street furniture is consistent, easy to maintain and in a simple contemporary style which complements the heritage buildings.

LM·LA Deniliquin Public Space Strategy

Town centre

The town centre of Deniliquin is laid out on a grid next to the Edward River. The CBD is bounded by the river on one side and the Lagoons and Parks system on the other. There are opportunities to improve connections between all three.

The streets are wide and generally welcoming. The central business district has generous footpaths and verandahs which provide almost continuous shade and shelter for pedestrians. This is particularly important in Deniliquin's hot summer climate.

A number of heritage buildings remain from the wool boom times. They contribute to the streets and reference an important part of Deniliquin's history.

Like many Australian towns, the town centre is vehicle dominated. Pedestrian and cyclist access should be improved to create a more shared space with better *access for all abilities*.

There are opportunities to consider:

- Ways to improve the overall appearance of the town centre
- Adaptive re-use of some buildings
- Ways to support existing business
- Initiatives to encourage and support more entrepreneurs
- Improves 'access for all abilities'
- A town centre which actively welcomes young and old, and everyone in between
- Better integration between Cressy Street and Waring Gardens

Cressy Street Waring Gardens integration

Taking the activity of the street into the gardens and bringing more of the green, welcoming feeling of Waring Gardens into Cressy Street.

Proposed

- significant tree planting to bring the gardens into Cressy Street
- · some garden beds / planting adjacent to rest areas to provide a green effect at pedestrian scale
- possible water sensitive urban design elements to use stormwater run-off from the road pavement to irrigate planted areas and to filter water before it enters the drainage system
- possible urban art elements to celebrate the history of Waring Gardens, the lagoons and the significant trees of Deniliquin
- explore opportunities to provide a new seating / memorial wall in sections with shade and clear pedestrian access between the street and the gardens. Ensure seating opportunities for people with mobility challenges are incorporated into the wall design

Green and welcoming streets

Refer Sketch Concept section for further information and guidance about ways to integrate more trees, provide more welcoming seating and rest areas. The Sketch Concept also suggests ways to encourage outdoor dining and better street front spaces for CBD businesses.

Future CBD Masterplan

The future CBD Masterplan provides an opportunity to build economic resilience in Deniliquin. In the short term, this will help to prepare businesses and minimise the risk of losing them during the disruption inevitably caused by any streetscape works. In the long term, it provides an opportunity to build a stronger economic foundation and to proactively address current trends and challenges.

- Refer to the Cato Street Redevelopment Project Business Community Engagement Report for strategies to involve and support businesses through all phases of the CBD Masterplan
- In collaboration with the Deniliquin Business Chamber, develop appropriately scaled, carefully tailored Business Planning Templates and make them available to both existing and new businesses
- Undertake an assessment of parking needs

Edward River Council Document Set ID: 39861 Version: 5, Version Date: 22/06/2018

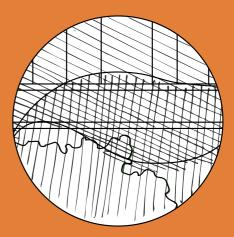


Refer Future Street Tree Masterplan

efer Futur

Waring Gardens

Masterplan



Taking the activity of the street into the gardens and bringing more of the green, welcoming feeling of Waring Gardens into Cressy Street



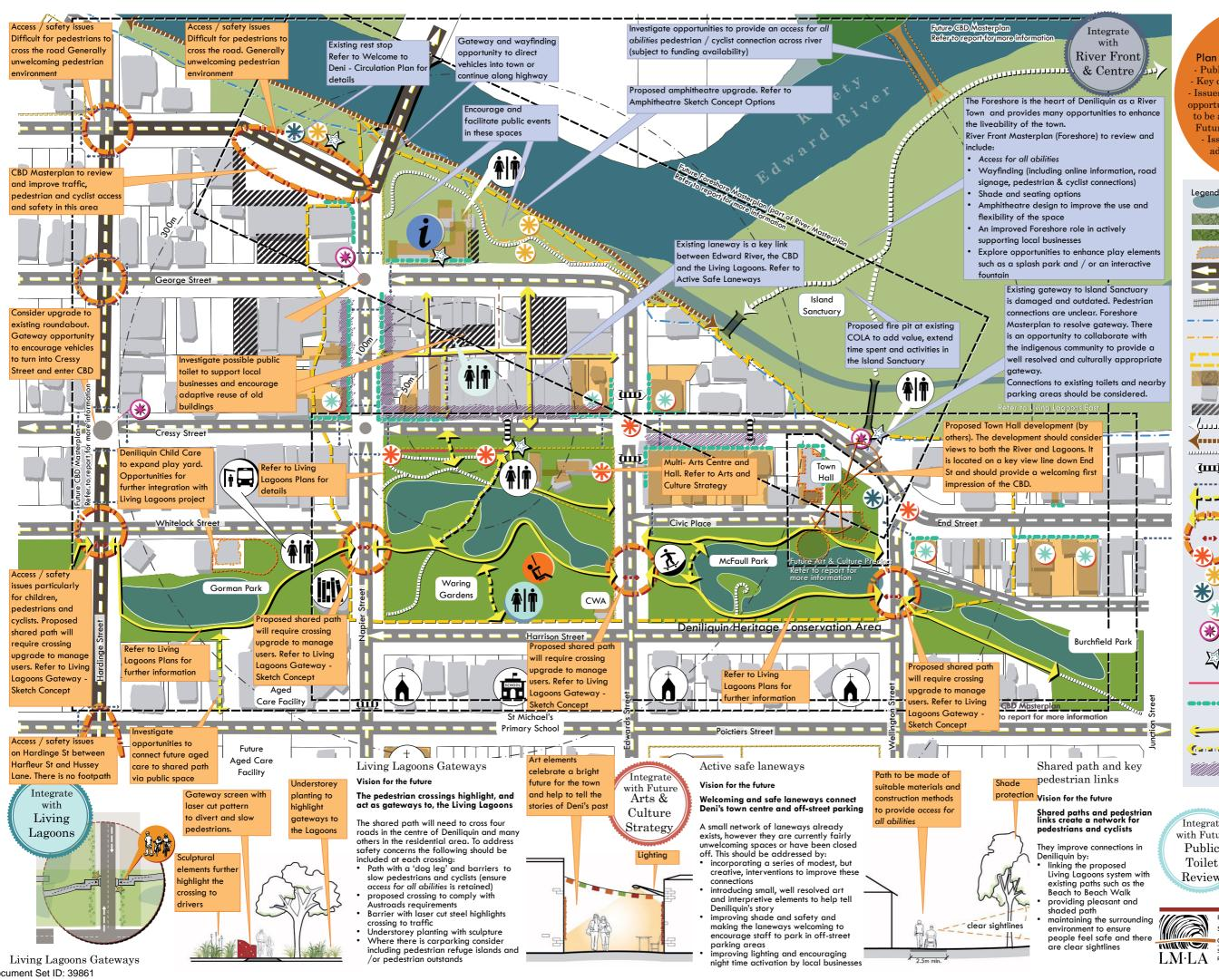
Integration of green spaces and outdoor street dining (All images sourced from the web)

I would like to see Deniliquin embrace diversity of our people and nurture existing residents rather then always looking outside of the township for the solution. There is plenty here which, with support, would have the town humming along. I would like to see Deniliquin appreciate and invest in the people who are here'

> Community Member Online DPSS survey

'Create a more Onli defined CBD and include central residential development. That would include a more food focused cultural environment'

> Community Member **Project HQ survey**





~ ~ ~ ~ ~

I a sua sual	
Legend	Existing Waterbody
No.	Island Sanctuary and the Foreshore
No.	Living Lagoons Park
	Proposed development
	RMS Road - Cobb Highway
	Main roads
	Railway track
	Existing wall levee
	Existing earthen levee
1771	Heritage Conservation Area
Car	Heritage overlay on building
	Existing building
4/////	Existing off street car parking
	Existing Beach to Beach walking trail
	Existing Beach to Beach boardwalk
	Existing walking/cycling trail
*>	Existing pedestrian crossing
	Proposed shared path major path
	Proposed shared path connector path
	Proposed crossings upgrade
	Existing sculptures/ monuments
	Existing long paddock sculpture
	Existing entry flags
	Existing heritage buildings contribute to the streets
()	Proposed roundabout upgrade
4	Wayfinding point required Town map, pedestrian directional signs, identifying marker, trail markers
<u> </u>	Waring Gardens wall
	Building facades make positive contribute to the streets
<u>(</u>	Proposed laneway upgrade (major connection)
Cananana	Proposed laneway upgrade
ŴŴŴ	Outdoor dining opportunity Refer Report - Deni Central 'Green and shady streets - outdoor dining opportunities'
ntegrate	Integrate

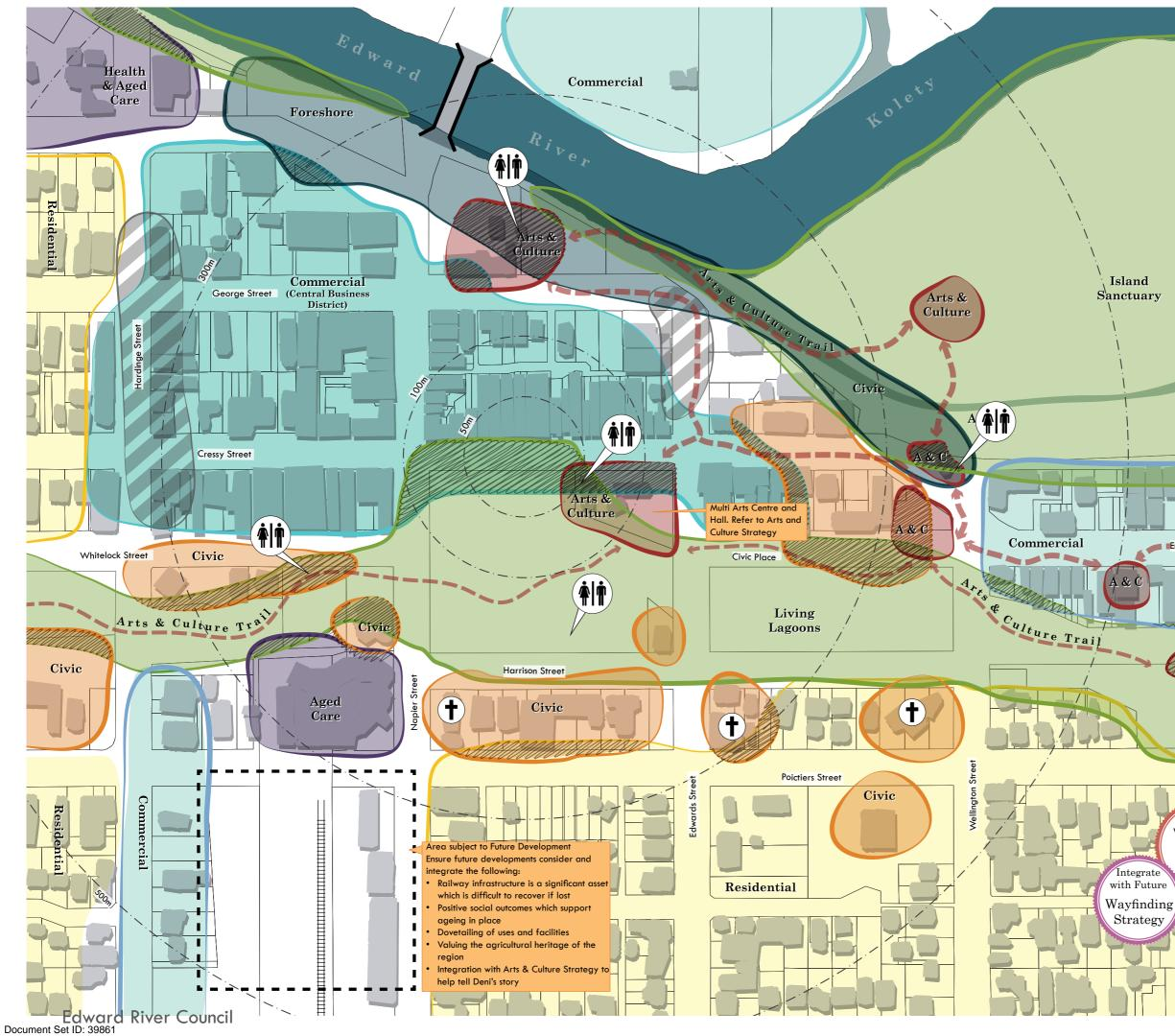




Project: Deniliquin Public Space Strategy Sheet: Deni Central Plan Client: Edward River Council Scale: 1:1,500 @ A1 Designed by: Revision: Drawn by: CR

LMLA 20.03.2018

DFN



Version: 5, Version Date: 22/06/2018

CBD Activation Deniliquin has been affected by significant changes in the regional economy and the agricultural sector specifically. The key challenges for the future are likely to be: • attracting new residents by making Deniliquin a great place to live

Deni

Centra

• attracting more visitors in the highly competitive regional tourism market

Overall, this will require a combination of valuing the assets and history Deniliquin has and actively embracing a positive future for the town and new ways of looking at old problems.

The town centre currently meets most daily needs however, many shops are closed on weekends or only open limited hours. A number of existing buildings are vacant or underutilised. This has resulted in a CBD streetscape that feels tired, has limited choice / activity and overall lacks economic vibrancy.

The original town layout provides a street grid that is easy to navigate. It has flat terrain that makes walking / cycling easy and well-proportioned buildings, many with deep verandahs which suit the climate. Overall, Deniliquin has much to offer already but lacks connections, synergy between existing uses and better presentation of both its buildings and its stories.

· Focus on building links between existing assets, precincts and activities

· Continue to work collaboratively with the Deniliquin Business Chamber to build collaborative, synergistic relationships between businesses rather than competitive ones · Actively encourage and support new residents, businesses and entrepreneurs

· Use Deniliquin's history and stories to create a clear 'point of difference' for the whole town Prioritise tree planting to ensure Deniliquin

retains it's 'green oasis' feeling even though many of the older trees are starting to reach the end of their Useful Life Expectancy (ULE)



Explore opportunities to encourage more activity, investment and economic vibrancy. Investment in good public areas, pedestrian links and streetscapes could be combined with initiatives and programs developed in collaboration with Deniliquin Business Chamber

Opportunity to integrate different precincts and foster synergies between uses

Possible Arts & Culture trail options linking existing art pieces & buildings with new works, interpretation and wayfinding





Project: Deniliquin Public Space Strategy Sheet: Precinct Plan Client: Edward River Council
 Client:
 Edward River Council

 LMV-LA
 Scole:
 1:1,500 @ A1
 Designed by:

 Revision:
 Drawn by: GC
 LMLA 20.03.2018



End Street

A & C

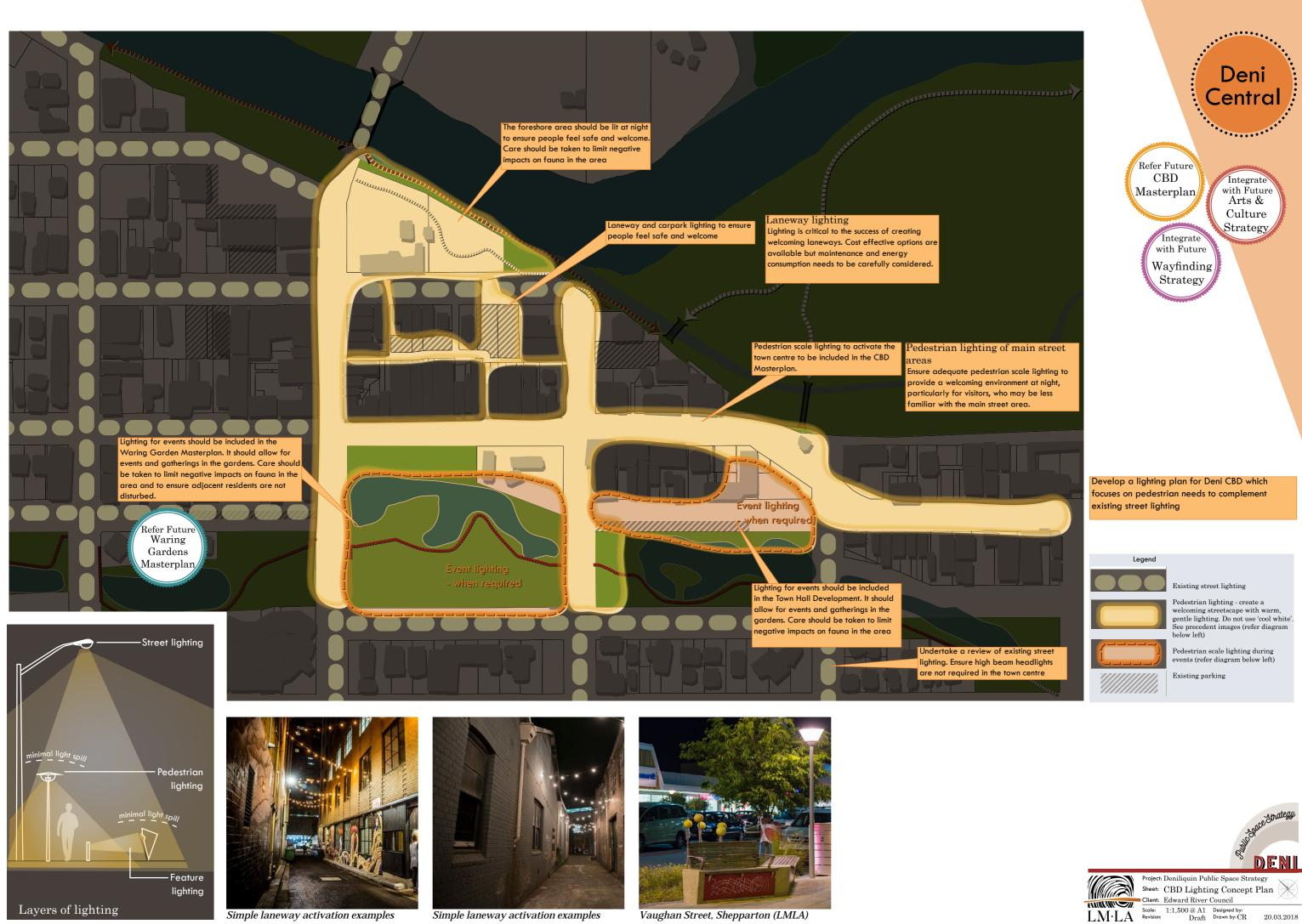
Integrate

with Future

Arts &

Culture

Strategy



Vaughan Street, Shepparton (LMLA)

Document Set ID: 39861 Version: 5, Version Date: 22/06/2018

LM·LA Deniliquin Public Space Strategy Deni Central



CBD - Circulation - Materials - Furniture - Businesses - Connections

Issue / Challenge

Deniliquin has a proud place in the history of the Australian wool industry which once dominated the global market. Wool and other agricultural products remain central contributors to the local economy however, changes in recent decades have had significant impacts on the region. The effect on the town is evident in the town centre with many of the heritage buildings underutiliised or in a state of disrepair, a moderately high number of shop vacancies, limited product variety on offer and a deserted feeling on weekends and in the evenings. Other regional centres, like Shepparton and Echuca, draw business from Deniliquin as they offer more services, variety and choice. Funding and resources for streetscape renewal works and maintenance are tightly constrained and the future CBD Masterplan will need to carefully consider these challenges and to develop responses which are well resolved and specifically tailored for Deniliquin.

Outcome needed

The town generally, and the CBD in particular, needs to actively focus on making Deniliquin a great place for both residents and visitors. More retail diversity - in terms of both product on offer and opening times - is needed. The CBD streets need to be more socially active and less vehicle dominated. Convenient parking needs to be retained and balanced with a better environment for pedestrians.

The future Masterplan needs to consider both the physical environment and the economic context. Streetscape upgrade works need to be carefully planned to minimise impact on trade during construction works. It also needs to develop an integrated plan to involve local traders and prepare them for streetscape works, support them during the inevitable disruption period and, in the long term, build economic resilience. Local businesses need to be encouraged to move to a model of 'collaboration' rather than 'competition'. In response to the growth of online shopping, helping them to specifically identify point of difference opportunities will benefit the whole town.

Design resolution needs to carefully consider long term maintenance. Select materials which will age well. Develop design responses which are practical and tailored to local skills and resources. Designs and built outcomes need to clearly demonstrate that Deniliquin values people and places a high level of trust in the community. The town's public places deserve more aesthetically pleasing responses than merely 'adequate' or 'serviceable' solutions.

The town is well laid out, key assets are all within an easy walk of each other and many of the original covered verandah walkways remain. The town doesn't need reinvention, it needs better connections, celebration of its existing assets and reinvigoration.

Underlying principles

Well resolved design, tailored specifically to suit Deniliquin and appropriate to the climate, particularly as it becomes more variable and challenging CBD streets are for people first

Australian country towns depend on convenient parking to support local businesses

Actions / future direction

Future CBD Masterplan

This is an exciting opportunity for Deniliquin, the surrounding region and the villages of Edward River Council. As a service centre to the surrounding agricultural region, Deniliquin is economically and socially important to a community well beyond the town boundaries. The Masterplan should acknowledge the strong relationship the town has with both the Edward River and the Living Lagoons. Good pedestrian, cyclist and *access for all abilities* paths are key to reinforcing and celebrating the links between all three. The environmental context should be reflected in the choice of materials, urban art elements, wayfinding and town marketing.

Aligned projects, strategies & policies

Cato Street Redevelopment Project - Business Community Engagement

Precedents



Consistent boulevard planting of medium to large trees



Integration of green spaces and outdoor street dining



Strong relationship between indoor and outdoor spaces



Green streets and tree to help cool buildings

(All images sourced from the web)

LM·LA Deniliquin Public Space Strategy Deni Central

CBD - Circulation - Materials - Furniture - Businesses - Connections

Central Business District (CBD)

The Central Business District needs to balance the needs of local residents and visiting tourists to ensure an active and vibrant town which is economically, environmentally and socially sustainable.

Between the river and the lagoons

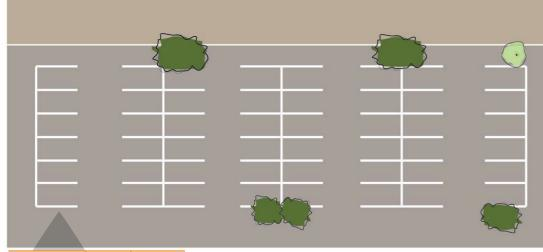
The CBD is bounded by the Edward River on one side and the Living Lagoons on the other. The relationship between all three needs to be reinforced and further developed to improve the town for both residents and visitors. The topography is generally flat and many of the connections already exist. They are not however, easily apparent and many newcomers are unaware of Deniliquin's location on the banks of the river or the entire network of public spaces in the lagoons and parks. Developing Deniliquin's reputation as a river town with great parks and lagoons will require an integrated approach to social, economic and environmental issues. It will also be a cornerstone of the future CBD masterplan.

Putting people first (before cars)

The town layout predates the era of vehicle dominance and was originally designed as a comfortable walking environment. In more recent times, driving and parking needs have taken precedence. The benefits of focusing more on walking / cycling in the town centre will include: improved health outcomes, more social interaction and more commercial activity. The future CBD masterplan will need to:

- include a character study to clearly identify the particular things that make Deniliquin special and make them a priority within the design
- create a better balance between pedestrian / cyclist needs and vehicle / driver needs using a sensitive, holistic and well resolved approach which is specifically tailored to Deniliquin
- · improve pedestrian / cyclist / connections within the CBD
- · acknowledge the cultural bias towards convenient parking in Deniliquin rather than walking
- · create shaded, welcoming rest areas at regular intervals throughout the CBD streets

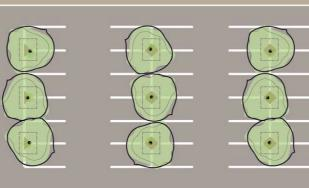
Existing



Existing carparks in Deniliquin tend to have few trees and shade protection is limited. Shrubs make the carpark unsafe at night

Edward River Council Document Set ID: 39861 Version: 5, Version Date: 22/06/2018

Proposed



Investigate opportunities to include more trees with clear trunks and shady canopies. In carpark areas where space is very limited, consider using tree cells



Refer Future CBD Masterplan Deni

Centra

Precedents





Vaughan Street Redevelopment (LMLA) in Shepparton with pedestrian scale, feature lighting





Shaded seating areas with benches to suit a range of uses and mobility challenges





Victoria Square Water Sensitive Urban Design (WSUD) directs stormwater to central median



Storm water directed to planted areas. Southport QLD.

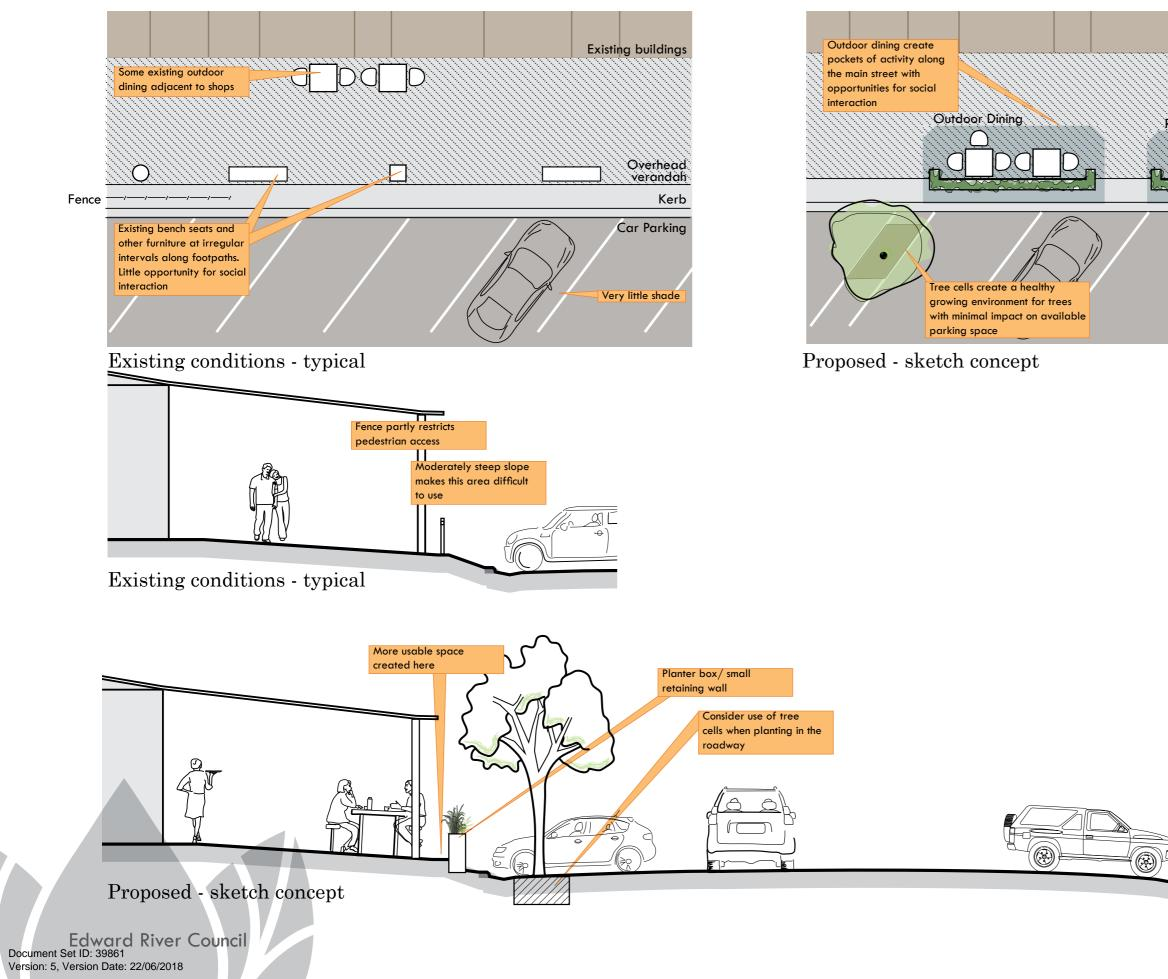


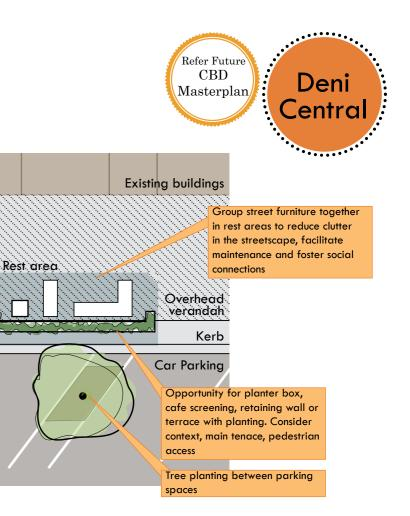
Examples of shaded carparking areas

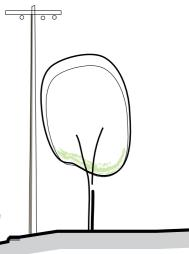
(Images 3-10 sourced from the web)

LM·LA Deniliquin Public Space Strategy Deni Central

Green and shady streets - outdoor dining opportunities







LM·LA

Deniliquin Public Space Strategy

River Front & Centre

Strengths, Weaknesses, Opportunities and Threats



Strengths

- Proximity to CBD
- Low key river environment which is less crowded and more accessible than many parts of the Murray
- + Red Gum trees along the banks
- Indigenous connection to Kolety / Edward River over millennia
- Rich cultural connections through Yarkuwa Knowledge Centre, Island Sanctuary and many culturally significant trees
- Clearly differentiated zones cater for a range of river uses and users
- McLean's Beach
- Willoughby's Beach
- Beach to Beach Walk
- Island Sanctuary, particularly its proximity to town
- Boat Club with recent funding for upgrade works
- Fishing Classic

Opportunities

- Clearly brand Deni as a 'River Town' with kayaking, biking and walking natural environment opportunities
- Tourism wayfinding using a range of media online, apps, signs, seat placement and maps
- Passive recreation equipment hire and launch points
- Fishing fostering fish breeding programs in the lagoons
- Foster and support existing businesses to build stronger links to the river which support the town overall
- Connect to future Arts & Culture Strategy

Weaknesses

- Visibility
- Wayfinding / signage
- Limited outside knowledge of Edward River
- Levee wall necessary for flood protection but restricts physical access and blocks views
- Few buildings which actively celebrate the River by providing outdoor dining / seating opportunities with water views
- Steep banks in places
- Accessibility to River stairs
- Limited opportunities for hiring or launching canoes / kayaks / lilos etc

Threats

- Flood
- Erosion caused by flooding, water skiing and wakeboarding
- Hot climate
- Long term water security
- Fluctuating water levels and potential impact on habitat of reversing summer and winter flows for irrigation management
- Invasive / exotic plant species

Edward River Council Document Set ID: 39861 Version: 5, Version Date: 22/06/2018

Vision for the Future

Deniliquin is well known as a River Town. The Wamba Wamba and Perrepa Perrepa people's relationship with the river and the surrounding landscape is acknowledged, supported and celebrated

The River is valued for its social, economic and environmental contribution. It is a public asset, shared by all, which offers respite on both hot summer days.

Invasive species, erosion and rubbish removal are actively managed in effective and integrated programs which are based on seasonal requirements.

Active recreation such as waterskiing and speed boating is supported in appropriate locations. More low impact and passive recreation sports have been fostered and developed. Launch points and hire equipment facilitate public access and enjoyment of the river. A range of mooring points and ramps cater for different watercraft.

Some *access for all abilities* is available at all key public areas (beaches, boat ramps, Island Sanctuary and main access points).

The levee continues to provide flood protection but doesn't disconnect the river from the town.

Commercial enterprise is encouraged, providing public access to the river is retained.

LM·LA

Deniliquin Public Space Strategy

River Foreshore

Strengths, Weaknesses, Opportunities and Threats



Strengths

- Proximity to CBD
- Well maintained, welcoming landscape overlooking the river
- Visitor Information Centre and Peppin Heritage Centre at 'heart' of Deni's connection to the river
- Amphitheatre location
- Long Paddock sculpture
- Crossing Cafe

Weaknesses

- Existing stairs are uncomfortably steep and do not provide 'access for all abilities'
- Inadequate shade for hot climate
- More trees needed, particularly in / adjacent to parking areas
- Public toilets are unwelcoming and do not comply with DDA or CPTED requirements

Opportunities

- Encourage more events
- Review available infrastructure (some existing power and water connections) and supplement as needed to facilitate events without negatively impacting on the landscaping or natural environment
- Adapt Amphitheatre to facilitate more regular use and to provide more equitable access

Threats

- Maintaining status quo in a changing economic, social and environment
- Failing to really embrace the river while many other towns are already doing so
- Underutilising a key part of Deni which already has a high level of maintenance resourcing and presents well

Edward River Council Document Set ID: 39861 Version: 5, Version Date: 22/06/2018

Vision for the Future

The Foreshore is the heart of Deniliquin as a River Town and is well used. The relationship between the river and the town is celebrated through a range of small - medium events and performance spaces, art, wayfinding and interpretive signs, rest opportunities and public access paths.

Access for all abilities is a core consideration of all design and building works.

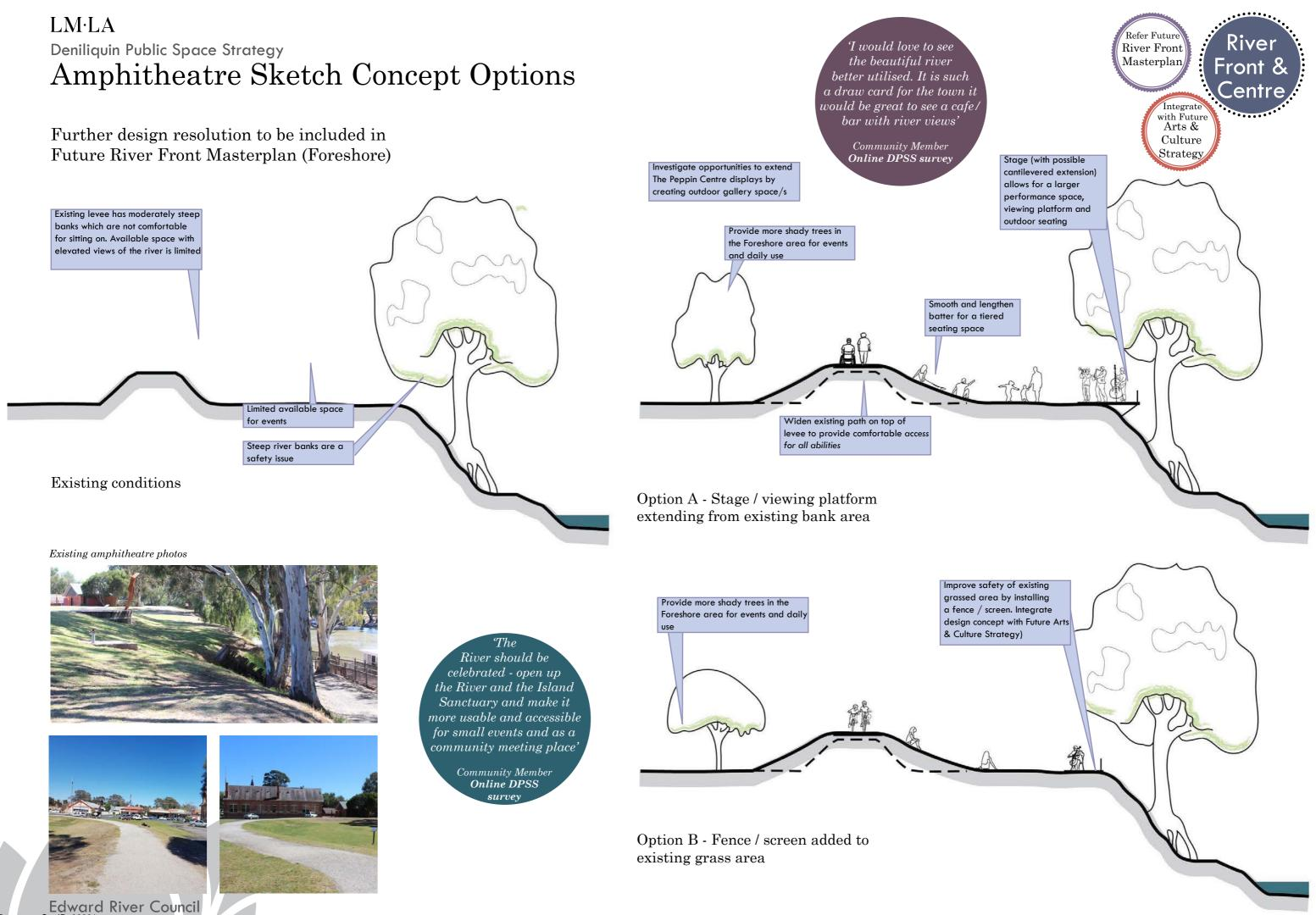
Wayfinding (including online information, road signage, pedestrian & cyclist connections) makes it easy to get to the Foreshore.

The area is shady with plenty of seating options. The amphitheatre provides a flexible space which is comfortable and safe for both performers and audiences.

The Foreshore provides a significant public asset which actively supports local businesses in Deniliquin.

Residents enjoy showing visiting family and friends around the town centre and the river foreshore.





LM·LA

Deniliquin Public Space Strategy

Living Lagoons

Strengths, Weaknesses, Opportunities and Threats



Weaknesses **Strengths** • Physical location in centre of town with links / potential System doesn't filter water before discharging to river • Not functioning as an integrated system links to river on either side • Semi natural habitat for birds, fish, turtles, water rats, • Number of road crossings and piped components - > broken habitat links frogs Strong community involvement - Lagoons Working · Deep lagoons with no bank work / planted safety batters Group, Yarkuwa, schools • Outflow to river requires pumping over levee wall during flood • Contributes to a green feeling in the town times • Flat topography makes flow difficult • Water quality - unknown and generally poor • System hasn't been designed or implemented as a whole · Capacity to withstand and manage flood event is limited **Opportunities** Threats • Create an integrated functioning wetland system Drain on maintenance resources • Potential economic contribution to Deni • Volunteer burn out • Bank works and planting - > improved safety and less • Breakdown between stakeholder groups lawn maintenance Accessing small amounts of funding only • Connected shared path network through lagoon system • Water security could impact on capacity to maintain with connections to river and top up system • Wider range of indigenous plant species reintroduced into • Flood landscape • Connecting existing assets - CBD, playgrounds, recreation facilities, river, library, schools and civic buildings

- Connecting people and environment -> education
- Pedestrian / cyclist off road path network
- Partnerships with Edward River Council, Lagoons Working Group, Yarkuwa Knowledge Centre, local schools, community groups and individuals
- Spaces / facilities for outdoor recreation
- Native fish breeding programs -> fish back into the river
- · Social inclusion, skills and capacity building
- Wayfinding and interpretive signage
- Night time activation
- Tree planting and preservation
- Removal of exotic and invasive species

Edward River Council Document Set ID: 39861 Version: 5, Version Date: 22/06/2018

Vision for the Future

The Living Lagoons projects have built on, and extended, the work undertaken by many community members over the years. A connected and integrated series of parks and wetlands for people, plants and animals has been created. It is an important public space building community involvement, social inclusion and local skills.

The Living Lagoons provide habitat for birds, fish, turtles, frogs, water rats, insects and reptiles. Native fish breeding programs are restocking the Edward River. This supports tourism and social connections and makes the town an attractive place to live.

Stormwater entering the system is filtered in the lagoons and discharged in a clean and healthy state to the river.

There are links - both water and paths to the river on either end of the system. It is a green spine which provides safe, off road paths linking schools, workplaces and civic facilities. It is used by both residents and visitors to access the river loop and the beach to beach walk.

In a particularly hot climate, the large trees are helping to reduce the urban heat island effect. There is a proactive and effective weed management program which is tailored to seasonal conditions.

Overall the Living Lagoons and the CBD are closely integrated. This brings a strong sense of nature right into the town. Spaces which facilitate a range of outdoor activities such as tai chi, kickabout, bocce, outdoor classrooms, gatherings and parties are well used and contribute to good health and wellbeing outcomes.

The Living Lagoons

Long term plan for a green, linked and integrated series of parks and waterways which connect to the Edward River

Vision for the Future

The Living Lagoons projects have built on, and extended, the work undertaken by many community members over the years. A connected and integrated series of parks and wetlands for people, plants and animals has been created. It is an important public space building community involvement, social inclusion and local skills.

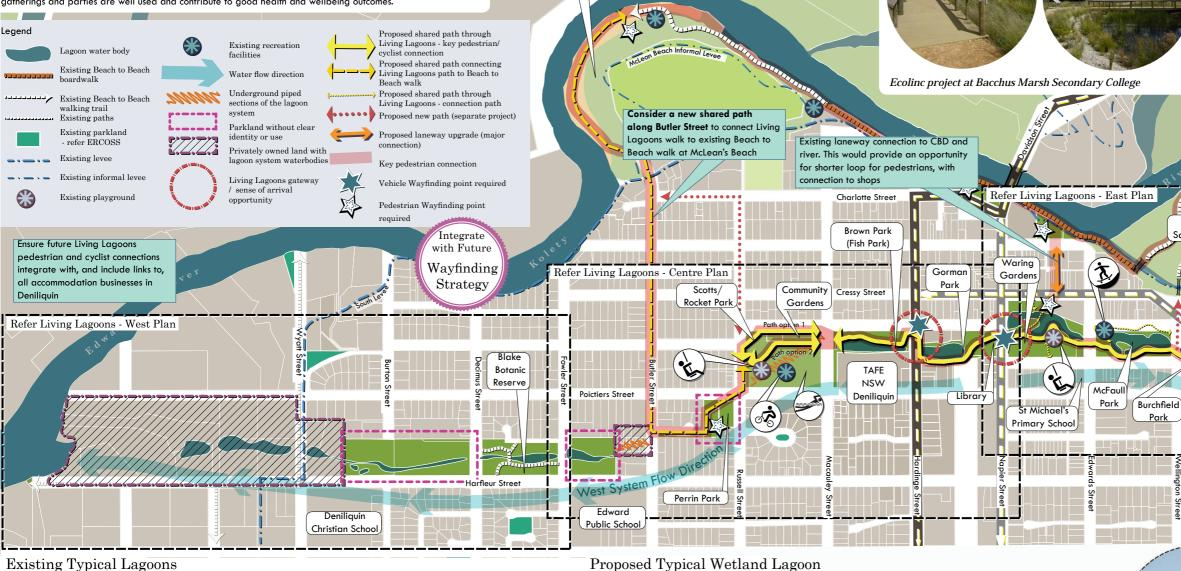
The Living Lagoons provide habitat for birds, fish, turtles, frogs, water rats, insects and reptiles. Native fish breeding programs are restocking the Edward River. This supports tourism and social connections and makes the town an attractive place to live.

Stormwater entering the system is filtered in the lagoons and discharged in a clean and healthy state to the river.

There are links - both water and paths - to the river on either end of the systems. It is a green spine which provides safe, off road paths linking schools, workplaces and civic facilities. It is used by both residents and visitors to access the river loop and the Beach to Beach walk.

In a particularly hot climate, the large trees are helping to reduce the urban heat island effect. There is a proactive and effective weed management program which is tailored to seasonal conditions.

Overall the Living Lagoons and the CBD are closely integrated. This brings a strong sense of nature right into the town. Spaces which facilitate a range of outdoor activities such as tai chi, kickabout, bocce, outdoor classrooms, gatherings and parties are well used and contribute to good health and wellbeing outcomes.



The Deniliquin Lagoons Group

are a well established community

group made up of members from

Edward-Wakool Anglers Association

Yarkuwa Indigenous Knowledge Centre,

dward River Council & Murray Local Land Services, & Deniliquin High School.

They have been doing a great

job of restoring and maintaining the

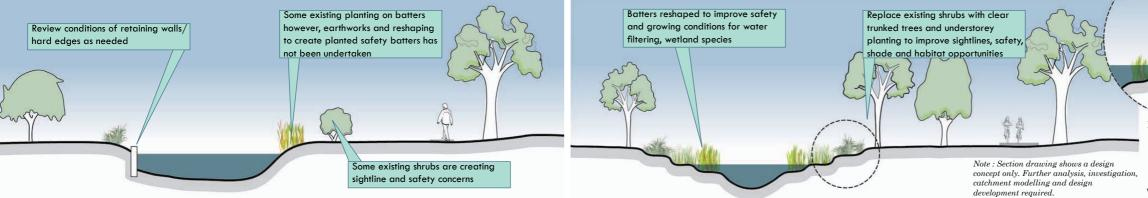
ting around the lagoons, establis

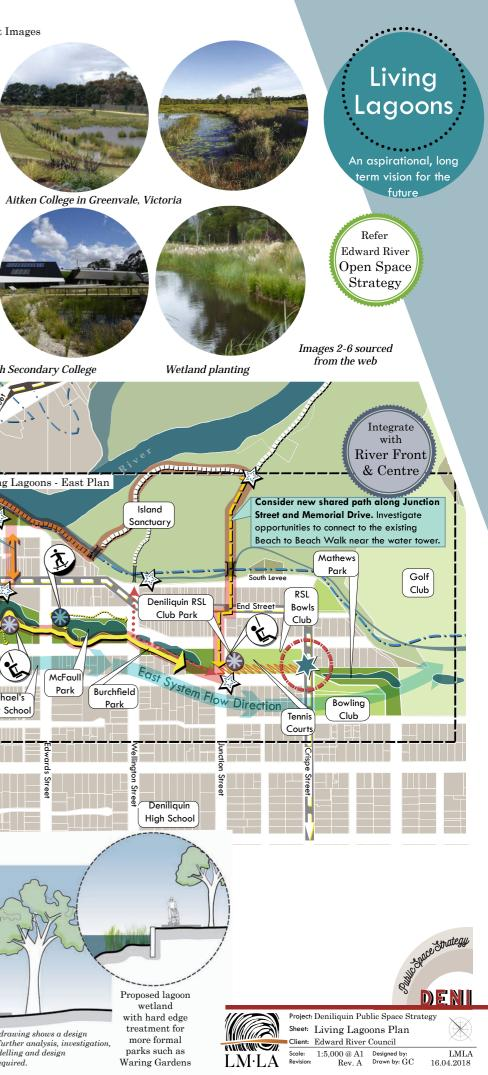
McLean's

Beach

ation facilities and encouragin

nmunity involvement





Constructed Wetland Precedent Images

Park Lane Wetland - LMLA

The Lagoons Group at work

Waring Gardens

The jewel of Deni's public parks with a functional wetland lagoon

Vision for the future

Overall Waring Gardens retains its well loved English garden style. The orname lake has been adapted to create an effective water filtration system, perhaps incorporating some hard edge treatments to retain the ornamental lake feeling. Waring Gardens feels like an extension of Cressy street and a part of the town centre. There is further integration between the street and the gardens. More opportunities are available for outdoor events, activities or a quiet lunch. Infrastructure is discrete but available, such as water tapping points, power connections and sewer connections to reduce the impact and cost of holding temporary events. This facilitates local events and keeps costs modest for organisers. It also minimises damage to infrastructure when events are set up.

> Refer Future Waring Gardens Masterplan

Waring Gardens caters for a wide range of uses and users. Over the years various elements have been added and an overall, holistic review is needed. Develop a Masterplan for Waring Gardens, review historical documents (available from the Historical Society) and develop an integrated design response which sensitively accommodates existing uses and creates spaces for future opportunities

Waring gardens has a number of large established trees which make a significant contribution to the CBD. Ongoing care and maintenance is needed. Develop a Tree Planting Plan as many of the trees are reaching the end of their Useful Life Expectancy (ULE) and a proactive tree planting program should be undertaken to ensure Waring Gardens continues to have large and significant trees in the future

The existing peacock enclosure does not meet current community standards and visually detracts from Waring Gardens. Resolve the peacock enclosure concerns by considering options to relocate the birds and remove the enclosure should be investigated. Alternatively a new, extended enclosure that meets current social and animal welfare requirements could make a significant contribution to the gardens

McFaull Park

Both a civic space and a great park for teenagers

Vision for the future

McFaull Park provides an outdoor civic space to the Town Hall, Council buildings and End Street. It acts as an 'outdoor extension' to the buildings and integrate with the Arts & Culture Strateay. The skatepark celebrates young people the town, the contribution they make and involves them in the future design of the whole park including the civic interface. The island with its bird hide has been embraced and expanded to provide more environmental education options.



Shaded outdoor classroom with plenty of

Burchfield Park

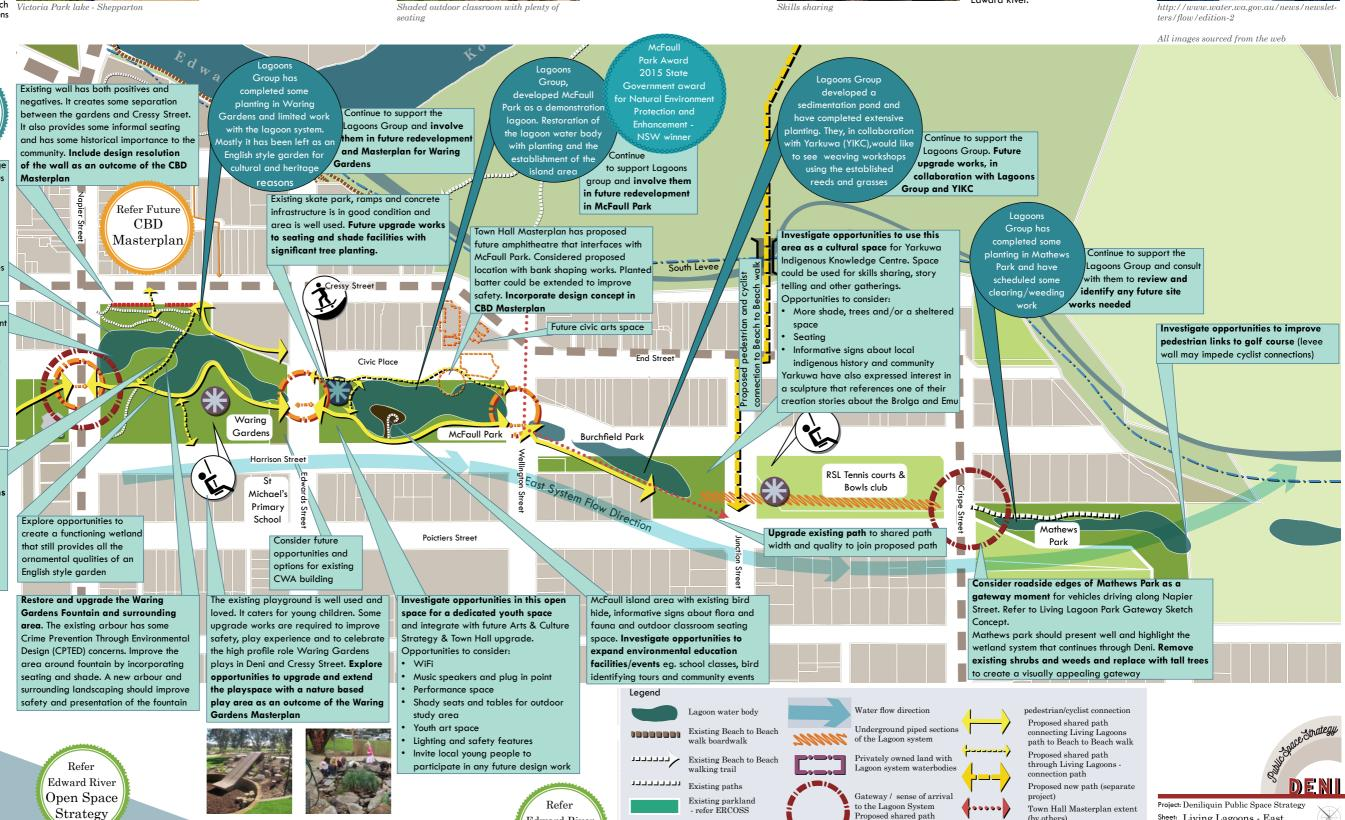
A place for learning, sharing and connecting

ision for the future

An unprogrammed space, embracing passive and informal active recreation . Burchfield Park continues to foster Yarkuwa Indigenous Knowledge Centre's volvement and integration by providing spaces and facilities for indigenous culture sharing and community gatherings. It is a place for sharing stories and skills.



Vision for the future Mathews Park is a small, well maintained public park. It welcomes residents and visitors to the Living Lagoons system. The Crispe Street Gateway marks Mathews Park as the start of the green spine lagoor system. Large shrubs have been replaced with shady trees. The waterway has been cleared and riparian plants remove the last of the urban stormwater pollutants flowing through the eastern branch of the Lagoons before the water enters the Edward River.



Edward River

Open Space

Strategy

*

Existing playground

Existing recreation

facilities

Edward River Council Document Set ID: 39861 Version: 5. Version Date: 22/06/2018

Living

agoons

Mathews Park

The start of the Living Lagoons on the eastern side



(by others)

oposed shared path

through Living Lagoons

Proposed crossings upgrade

Proposed laneway upgrade (major connection

Project: Deniliquin Public Space Strategy Sheet: Living Lagoons - East Client: Edward River Council Scale: 1:2,000 @ A1 Designed by: Revision: Drawn by: GC

LMLA 20.03.2018

Perrin Park

Modest, but significant indication of new investment in the western suburbs of Deniliquin

Vision for the future

Document Set ID: 39861

Version: 5, Version Date: 22/06/2018

Perrin Park is a small, unfenced, welcoming neighbourhood park with passive recreation and seating. Careful site design has redeveloped the existing watercourse into a swale with planted batters. The site challenges of pinch points and change in flow direction have been turned into a well resolved, functioning design solution which aesthetically fits with a natural wetland.



Relaxing on mounds

Scotts Park / BMX Park

An active, well loved community space which dovetails use of the facilities and successfully caters for a wide range of uses

Vision for the future

Local community members are actively involved in the design and implementat of new facilities and help to care for existing assets. Social and historical connections to the site have been fostered and extended. Scotts Park continues to provide happy childhood memories for generations to come



Eli Brown Park (Fish Park) Werrpanakata' (fishing place)

An inclusive, welcoming park with facilities to support learning about indigenous species of plant, animals and fish

Vision for the future

A shady park that continues to foster community and stakeholder involvement and ownership. It provides spaces and facilities for education, skill building and cultural connections. Bank reshaping integrates with existing fishing platforms and continues to provide fishing opportunities to people in wheelchairs, people with mobility challenges and the wider community.

ishing for all





Gorman Park

A park wetland that brings joy and sharing opportunities for both kids and adults

Vision for the future

Park for young and old, and everyone in between. Visually appealing for the kids at Childcare and the Aged Care residents Wetland batters are planted for safety and to encourage habitat opportunities for wetland creatures. This builds positive experiences for kids and enriches the lives of those in Aged Care. The park integrates with the Library and provides a quiet place to read, listen and watch.



A wetland for young and old to share All images sourced from the web

 $\begin{array}{c|c} \hline & \\ \mbox{Scale:} & 1:2,000 @ A1 & \mbox{Designed by:} \\ \hline & Revision: & Rev. A & \mbox{Drawn by:} GC \\ \hline \end{array}$

Indigenous plant species of the **Riverina Plains have historically** been cleared for agricultural purposes. Re-introducing a mix of species, native to the region, in parks within the town provides many benefits:

- Habitat for native animals, birds and reptiles
- Educational opportunities • Low water and maintenance
- requirements • Species which are specifically adapted to this landscape and
- climate
- Seed and plant propagation













Parkland between Decimus Street & Wyatt Street

An extension to Blake Reserve that makes a important contribution to the community of Deni

Vision for the future This park has a name and a clear identity as an indigenous species reserve which links to Blake Reserve and continues to re-introduce, showcase and protect plants and animals which are native to the region. Community members are actively

involved in the design and implementation and continue to build local skills and knowledge sharing.

roots

Vision for the future

Community re-vegetation efforts



Document Set ID: 39861 Version: 5, Version Date: 22/06/2018

Blake Botanical Reserve

A reinvigorated showcase of indigenous species of the region with strong community

Blake Reserve is a showcase of indigenous species in a residential area with strong community connections. The reserve fosters education and broader community understanding of the value of indigenous species. Trees have matured well and provide good shade. There are good sightlines and ongoing weed and understorey maintenance keeps

the Reserve presenting well. Tired furniture has been replaced with new, well chosen ones which ensure community members and visitors feel welcome and valued.

Some of the original community members who helped to establish Blake Reserve have provided mentoring and skill building in the reinvigoration of the Reserve. Upgrades and maintenance work have helped to inspire community enthusiasm and encourage others to get involved.

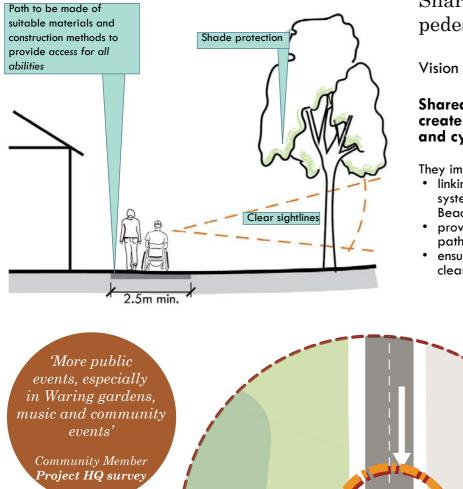


knowledge

All images sourced from the web

LMLA

LM·LA **Deniliquin Public Space Strategy** Living Lagoons Sketch Concepts



Shared path and key pedestrian links

Vision for the future

Shared paths and pedestrian links create a network for pedestrians and cyclists

They improve connections in Deniliquin by:

- linking the proposed Living Lagoons system with existing paths such as the Beach to Beach Walk
- providing pleasant and shaded paths
- ensuring people feel safe and there are clear sightlines

Living Lagoons

Gateways

Vision for the future

The pedestrian crossings highlight an act as gateways to the Living Lagoons

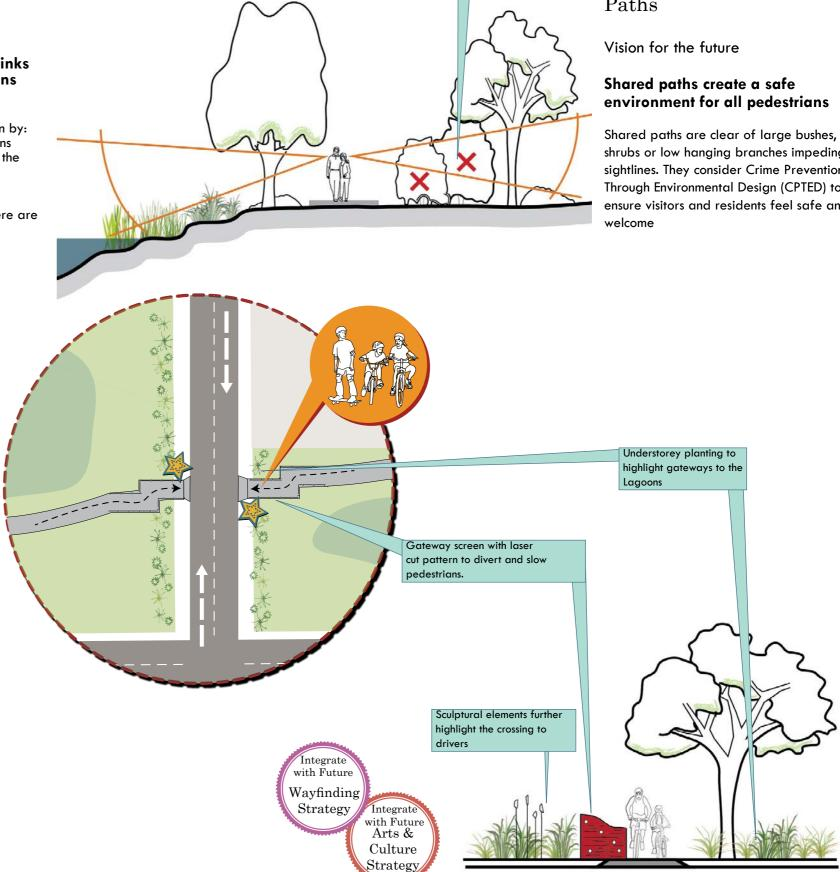
- proposed crossing to comply with Austroads requirements
- The shared path will need to cross four roads in the centre of Deniliquin and many others in the residential area. To address safety concerns the following should be included at each crossing:
- Path with a 'dog leg' and barriers to slow pedestrians and cyclists (ensure access for all abilities is retained)
- Barrier with laser cut steel highlights crossing to traffic
- Understorey planting with sculpture

Edward River Council

Document Set ID: 39861

Version: 5, Version Date: 22/06/2018

• Where there is carparking consider including pedestrian refuge islands and /or pedestrian outstands



Large shrubs removed to

create clear sightlines





Living Lagoons Shared Paths

shrubs or low hanging branches impeding sightlines. They consider Crime Prevention Through Environmental Design (CPTED) to ensure visitors and residents feel safe and

LM·LA Deniliquin Public Space Strategy Project Implementation

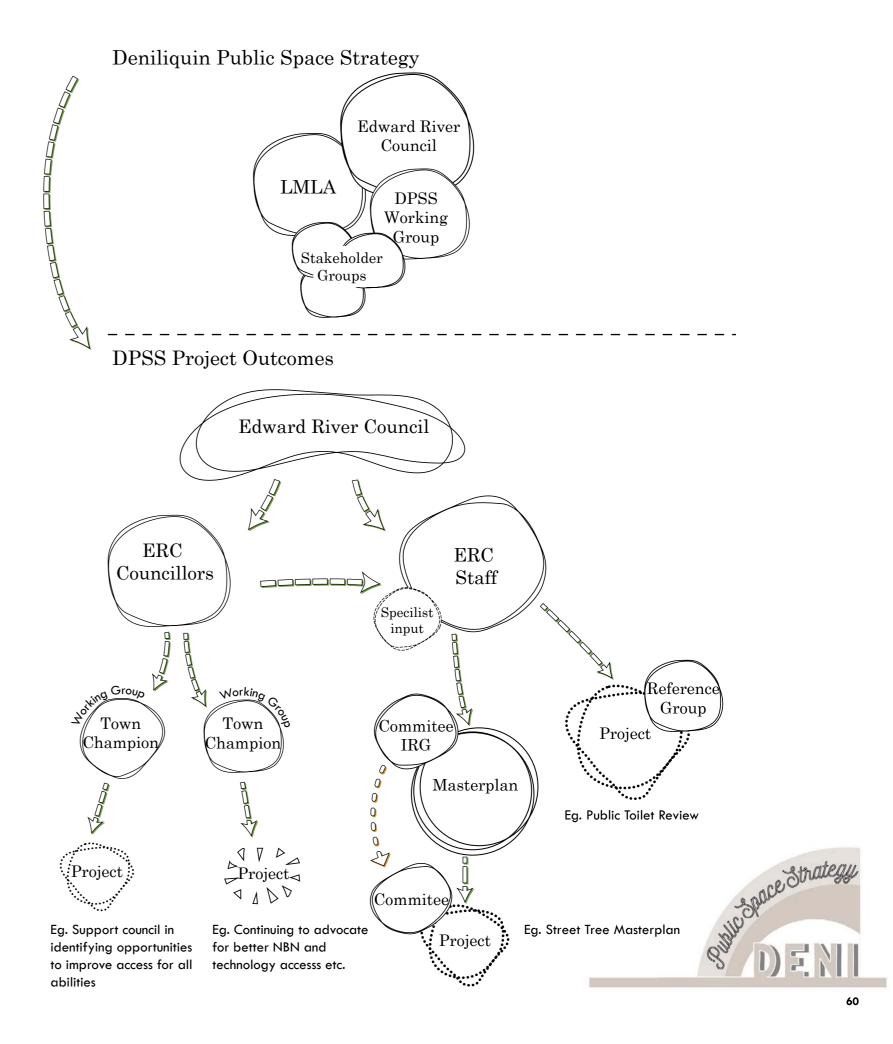
Integrating the DPSS with Council processes

The community engagement process undertaken for the DPSS project provides a strong foundation for the future of public space in Deniliquin. Implementing the projects and actions will require an integrated Council and community approach.

Depending on the scale of work and the specialist skills /resourcing needed, projects could be delivered in a number of different ways. Some possible options include:

- through a 'Town Champions' Working Group
- by ERC staff (with specialist input where its needed)
- through a Project Reference Group working in collaboration with ERC

The Action Plan should be amended and updated as project delivery and ERC processes are refined and further developed in the future.



LM·LA Deniliquin Public Space Strategy Appendix

Facts & Figures

Issues and Opportunities Plans

Project feedback matrix

Links to further information



LM·LA Deniliquin Public Space Strategy

How does Deni compare?

Population - labour force - occupational structure

The following population, employment and industry figures have been collated to provide a snapshot of Deniliquin in comparison to state averages and comparable towns / regions. They have been included to provide a background to the Deniliquin Public Space Strategy and to support the project vision. Further detailed analysis and interpretation will be needed but are outside of the scope of the current project.

Population, 2016-2031

Municipality	2016	2031	Change 2016-31	AAGR 2016-31
Berrigan Shire Council (NSW) ¹	8,400	8,000	-400	-0.3%
Edward River Council (NSW) ¹	8,650	7,800	-850	-0.7%
Murray River Council (NSW) 1	11,550	12300	+750	+0.4%
Campaspe Shire Council (VIC) ²	37,060	38,790	+1,730	+0.3%
Moira Shire Council (VIC) ²	29,110	32,040	+2,930	0.6%

Source:1 2016 New South Wales State and Local Government Area Population Projections, NSW Department of
Planning & Environment; 2Department of Environment, Land, Water and Planning, Victoria in Future 2016;
Notes:Notes:AAGR = Annual Average Growth Rate

Figures rounded

Labour Force, March 2017

3,130	125	3,250	0.00/	
		5,250	3.8%	
3,320	210	3,530	5.9%	
4,520	145	4,670	3.1%	
18,210	1,030	19,240	5.4%	
13,520	790	14,310	5.5%	
3,805,100	203,700	4,008,800	5.1%	
3,069,000	190,200	3,259,200	5.8%	
	18,210 13,520 3,805,100 3,069,000	18,210 1,030 13,520 790 3,805,100 203,700 3,069,000 190,200	18,210 1,030 19,240 13,520 790 14,310 3,805,100 203,700 4,008,800	

Australian Government Department of Employment, Small Area Labour Markets – March Quarter 2017 Figures rounded

Occupational Structure, 2011

Occupation	Berrigan Shire Council (NSW)		Edward River Council (NSW)		Murray Shire Council (NSW)		Campaspe Shire Council (VIC)		Moira Shire Council (VIC)		NS W	VICT ORIA
	No.	Share	No.	Shar	No.	Shar	No.	Shar	No.	Shar	Shar	Share
Professionals	41	12.2	53	е 13.8	59	е 12.4	2.0	е 13.1	1.0	е 11.4	е 22.7	13.0
Professionals	5	12.2 %	2	13.0	59 4	12.4 %	2,0 90	13.1 %	1,3 28	11.4 %	<i>22.7</i> %	- 13.0 %
Managers	71	21.0	78	20.4	1,2	27.0	2,9	18.5	2,4	20.6	13.3	22.0
Managers	6	%	3	%	97	%	50	%	01	%	%	%
Technicians and Trades Workers	474	13.9 %	525	13.7 %	61 5	12.8 %	2,3 41	14.7 %	1,6 58	14.2 %	13.2 %	13.2
Community and Personal	37	10.8	40	10.5	43	9.0	1,5	9.6	1,0	9.3	9.5	9.1%
Service Workers	0	%	2	%	2	%	29	%	85	%	%	
Clerical and Administrative	32	9.5%	47	12.4	47	10.0	1,6	10.5	1,1	9.6	15.1	14.5
Workers	5		6	%	9	%	75	%	18	%	%	%
Sales Workers	26	7.9%	35	9.1	39	8.2	1,4	9.3	1,0	8.7	9.3	9.6 %
	9	0/	0	%	4	%	87	%	12	%	%	
Machinery Operators and Drivers	324	9.5%	284	7.4 %	33 7	7.0 %	1,2 17	7.6 %	855	7.3 %	6.4 %	6.0 ⁰
Labourers	470	13.8 %	429	11.2 %	57 8	12.0 %	2,3 55	14.8 %	1,9 55	16.8 %	8.7 %	8.9 ⁰
Not stated	30	0.9%	31	0.8 %	56	1.2 %	144	0.9 %	130	1.1 %	0.8 %	2.29
Inadequately described	20	0.6%	33	0.9	25	0.5 %	163	1.0 %	114	1.0 %	1.0 %	1.49
Total	3,4 13	100.0 %	3,8 45	100. 0%	4,8 07	100. 0%	15, 951	100. 0%	11, 656	100. 0%	100. 0%	100. %

Source: ABS Census of Population and Housing 2011



LM·LA Deniliquin Public Space Strategy How does Deni compare?

Industry structure - business structure

Industry Structure, 2011

Industry Sector	SI Co	rigan hire uncil SW)	Co	River Council (NSW)		Murray Shire Council (NSW)		paspe hire til (VIC)		a Shire :il (VIC)	NSW	VICTO RIA
	No.	Share	No.	Share	No.	Share	No.	Share	No.	Share	Share	Share
Agriculture,	646	18.9	700	18.1	1,0	20.8	2,05	12.9	1,92	16.5	2.2%	2.3%
Forestry and Fishing		%		%	00	%	7	%	9	%		
Mining	3	0.1%	11	0.3%	16	0.3%	74	0.5%	29	0.2%	1.0%	0.4%
Manufacturing	290	8.5%	269	7.0%	390	8.1%	2,31 2	14.5 %	1,72 4	14.8 %	8.4%	10.7%
Electricity, Gas, Water and Waste Services	56	1.6%	103	2.7%	60	1.2%	204	1.3%	107	0.9%	1.1%	1.1%
Construction	229	6.7 %	254	6.6%	344	7.2%	1,26 8	8.0%	907	7.8%	7.3%	8.3%
Wholesale Trade	87	2.5%	106	2.7%	157	3.3%	434	2.7%	382	3.3%	4.4%	4.5%
Retail Trade	348	10.2 %	428	11.1 %	474	9.9%	1,82 1	11.4 %	1,25 1	10.7 %	10.3 %	10.8%
Accommodatio n and Food Services	299	8.8%	233	6.0%	535	11.1 %	1,05 5	6.6%	867	7.4%	6.7%	6.1%
Transport, Postal and Warehousing	198	5.8%	161	4.2%	168	3.5%	622	3.9 %	465	4.0%	4.9 %	4.7%
Information Media and Telecommunic ations	10	0.3%	34	0.9%	26	0.5%	102	0.6%	57	0.5%	2.3%	2.0%
Financial and Insurance Services	32	0.9%	77	2.0%	79	1.6%	264	1.7%	157	1.3%	5.0%	4.1%
Rental, Hiring and Real Estate Services	25	0.7%	33	0.9%	51	1.1%	146	0.9%	97	0.8%	1. 6 %	1.4%
Professional, Scientific and Technical Services	92	2.7%	150	3.9%	138	2.9%	495	3.1%	301	2.6%	7.9 %	7.8%
Administrative and Support Services	69	2.0%	76	2.0%	73	1.5%	269	1.7%	208	1.8%	3.3%	3.3%
Public Administration and Safety	126	3.7%	219	5.7%	223	4.6%	606	3.8%	356	3.1%	6.1%	5.3%
Education and Training	250	7.3%	257	6.6%	301	6.3%	1,08 2	6.8%	663	5.7%	7.9 %	8.0%
Health Care and Social Assistance	403	11.8 %	509	13.2 %	437	9.1%	1,93 2	12.1 %	1,35 1	11.6 %	11.6 %	11.6%
Arts and Recreation Services	29	0.8%	23	0.6%	82	1.7%	192	1.2%	112	1.0%	1.5%	1.7%
Other Services	128	3.8%	128	3.3%	134	2.8%	612	3.8%	399	3.4%	3.7%	3.6%
Inadequately described	45	1.3%	47	1.2%	57	1.2%	170	1.1%	139	1.2%	1.3%	1.3%
Not stated	48	1.4%	50	1.3%	66	1.4%	222	1.4%	169	1.4%	1.2%	1.1%
Total	3,4	100.0	3,8	100.0	4,81	100.0	15,9	100.0	11,6	100.0	100.0	100.0
	13	%	68	%	1	%	39	%	70	%	%	%

Business Structure, 2016

Business Types	Deniliqui n SA2			oama SA2	Reg	liquin gion A2	Bal Re	ntwort h- ranald egion 5A2	Fin Jeri	mwal – ley – lderie A2	SI Co	paspe hire uncil GA	SI Co	oira nire uncil GA
	Ν	Shar	Ν	Shar	No.	Shar	Ν	Shar	No	Shar	No	Shar	No	Shai
	о.	е	о.	е		е	о.	е		е		е		е
Agriculture, Forestry and	1	18.3	4	10.4	541	59.9	2	60.2	58	44.9	14	35.0	11	38.4
Fishing	2	%	2	%		%	9	%	2	%	68	%	88	%
C C	6						7							
Mining	0	0.0	0	0.0	0	0.0	4	0.8	0	0.0	6	0.1	6	0.2
		%	-	%	-	%		%	-	%	-	%	-	%
Manufacturing	2	2.9	2	7.0	27	3.0	1	3.0	33	2.5	17	4.1	13	4.3
	ō	%	8	%	-/	%	5	%		%	3	%	4	%
Electricity, Gas, Water	6	0.9	3	0.7	3	0.3	Ő	0.0	3	0.2	5	0.1	11	0.4
and Waste Services	Ŭ	%	Ŭ	%	Ŭ	%	Ŭ	%	Ŭ	%	Ŭ	%		%
Construction	9	14.0	8	22.1	62	6.9	3	7.9	11	9.2	60	14.3	39	12.
	6	%	9	%	01	%	9	%	9	%	2	%	6	%
Wholesale Trade	1	2.0	1	4.5	14	1.6	4	0.8	32	2.5	83	2.0	71	2.3
wholesule hidde	4	%	8	%	14	%	-	%	52	2.5	05	2.0	<i>/</i> 1	2.3
Retail Trade	3	5.7	1	4.2	20	2.2	1	2.4	65	5.0	28	6.7	18	5.8
kelali Irade	3 9	%	7	4.z %	20	%	2	2.4 %	05	%	20	%	0	5.c %
Accommodation and	3	5.1	3	8.5	44	4.9	2	4.9	59	4.6	15	3.7	12	3.9
Food Services	3 5	5.1 %	3 4	8.5 %	44	4.9 %	2 4	4.9 %	39	4.0 %	7	3.7 %	12	3.9 %
	5 6		4		07				77		19		17	
Transport, Postal and	-	8.7	9	4.7	37	4.1	3	6.1	77	5.9		4.7	2	5.6
Warehousing	0 3	%	3	%	2	%	0	%	0	%	7	% 0.2	_	%
Information Media and	3	0.4	3	0.7	3	0.3	0	0.0	0	0.0	8	• ·	6	0.2
Telecommunications	,	%	2	%	22	%	~	%	40	%	22	%	10	%
Financial and Insurance	6	9.9 %	2	6.5	32	3.5	5	1.0	48	3.7	23	5.6 %	13	4.2
Services	8		6	%	50	%		%		%	6		1	%
Rental, Hiring and Real	6	9.6	4	11.9	50	5.5	1	3.0	11	8.9	30	7.3	21	6.8
Estate Services	6	%	8	%		%	5	%	5	%	6	%	1	%
Professional, Scientific	5	7.3	2	5.5	16	1.8	1	2.4	38	2.9	19	4.5	12	3.9
and Technical Services	0	%	2	%		%	2	%		%	0	%	1	%
Administrative and	1	2.6	1	3.2	16	1.8	6	1.2	25	1.9	74	1.8	60	1.9
Support Services	8	%	3	%		%	_	%	-	%		%		%
Public Administration and	3	0.4	0	0.0	0	0.0	0	0.0	0	0.0	3	0.1	10	0.3
Safety		%		%		%		%		%		%		%
Education and Training	3	0.4	5	1.2	3	0.3	6	1.2	7	0.5	25	0.6	13	0.4
		%		%		%		%		%		%		%
Health Care and Social	2	3.3	1	4.2	12	1.3	0	0.0	23	1.8	12	3.0	83	2.7
Assistance	3	%	7	%		%		%		%	4	%		%
Arts and Recreation	4	0.6	3	0.7	3	0.3	3	0.6	8	0.6	29	0.7	19	0.6
Services		%		%		%		%		%		%		%
Other Services	4	7.1	1	3.0	13	1.4	1	2.4	47	3.6	18	4.3	12	4.1
	9	%	2	%		%	2	%		%	0	%	7	%
Not Classified	5	0.7	3	0.7	7	0.8	9	1.8	14	1.1	51	1.2	32	1.0
		%		%		%		%		%		%		%
Total	6	100.	4	100.	903	100.	4	100.	1,2	100.	4,1	100.	3,0	100
	8	0%	0	0%		0%	9	0%	95	0%	98	0%	92	0%
	8		2				3		-		-	- / •	_	- /

ABS Counts of Australian Businesses, including Entries and Exits, June 2012 to June 2016 Source:



LM·LA Deniliquin Public Space Strategy How does Deni compare?

Tourism

Hotel, Motel and Apartments Accommodation (with 15 Rooms or more), March Quarter 2016

	Establishments	Rooms	Beds	Room Occupancy Rate	Bed Occupancy Rate
Echuca	14	433	1,119	58%	40%
Deniliquin Region	8	199	676	42%	20%
Moama	11	351	1,031	57%	42%
Tocumwal - Finley - Jerilderie	17	413	1,342	32%	18%

Source: ABS Tourism Accommodation, Australia 2015-16

Unoccupied Dwellings, June 2016

	Occupied Dwellings	Unoccupied Dwellings	Total Dwellings	Unoccupied Dwelling Share
Berrigan Shire Council (NSW)	3,260	640	3,900	16.4%
Edward River Council (NSW)	3,380	470	3,850	12.2%
Murray River Council (NSW)	4,470	930	5,400	17.2%
Campaspe Shire Council (VIC)	13,860	1,990	15,850	12.6%
Moira Shire Council (VIC)	10,900	2,020	12,920	15.6%
New South Wales	2,604,320	284,740	2,889,060	9.9%
Victoria	2,112,700	278,630	2,391,330	11.7%

Source: ABS Census of Population and Housing, 2016



LM·LA Deniliquin Public Space Strategy

Issues and Opportunities Plans

- Welcome to Deni Issues and Opportunities Plan
- · Deni Central Issues and Opportunities Plan
- River Front & Centre Issues and Opportunities Plan -**Overall Scale**
- River Front & Centre Issues and Opportunities Plan CBD Scale (Foreshore)
- Living Lagoons Issues and Opportunities Plan Overall Scale
- Living Lagoons Issues and Opportunities Plan CBD Scale (Waring Gardens, McFaull Park & Gorman Park







To/Mayrung

Entries Summary

The existing town approaches have very few street trees or features. The first impression for the visitor is a dry, inland town. It doesn't present as a destination. There are opportunities to present Deniliquin as a shady, green oasis on The Plains and to celebrate the Edward River environment.

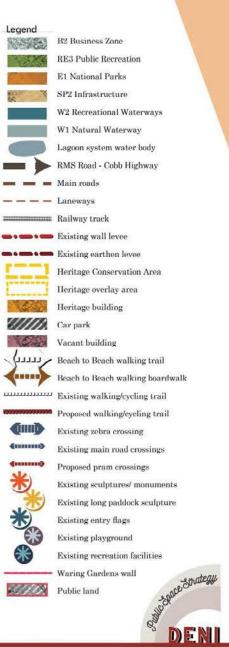
The existing town entry signs include indigenous species planting of shrubs and smaller trees. The signs use a stencil cut style of lettering which references the importance of wool to the region – both historically and as an important part of the current local economy. The planting has generally established well. It not only provides some habitat opportunities but also showcases indigenous species which were once much more commonly found on the plains.

There are opportunities to review the location of the signs. Current RMS regulations generally allow a smaller setback from the road edge – around 9m. Consider opportunities to relocate the signs closer to the town centre and to re-use components of the existing signs. Visibility & legibility issues could be improved with further design resolution.





N. W.	Peter	1	E
-			
-	-	-	-
	and the second		1
		東市合	N.F
		T	7

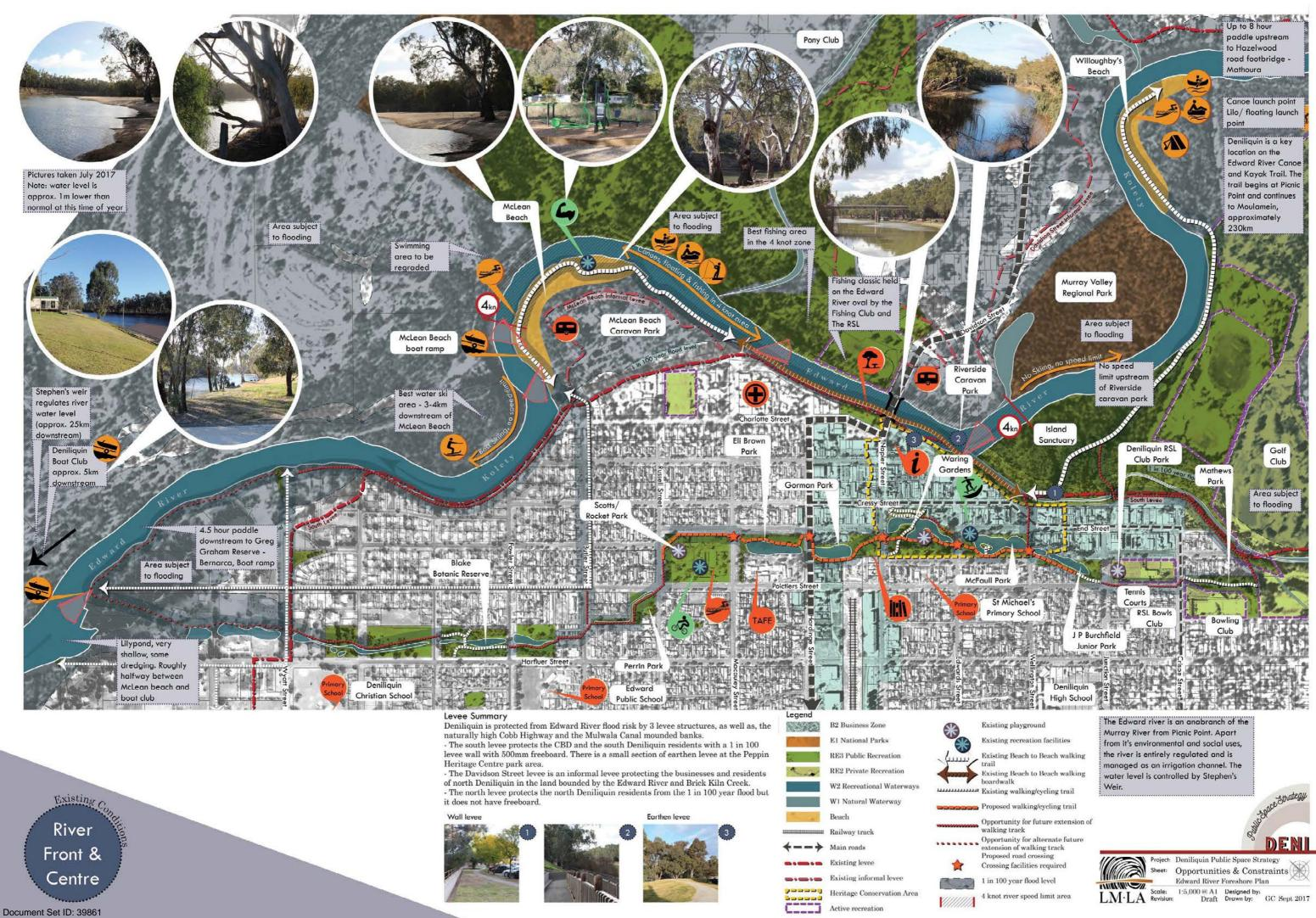


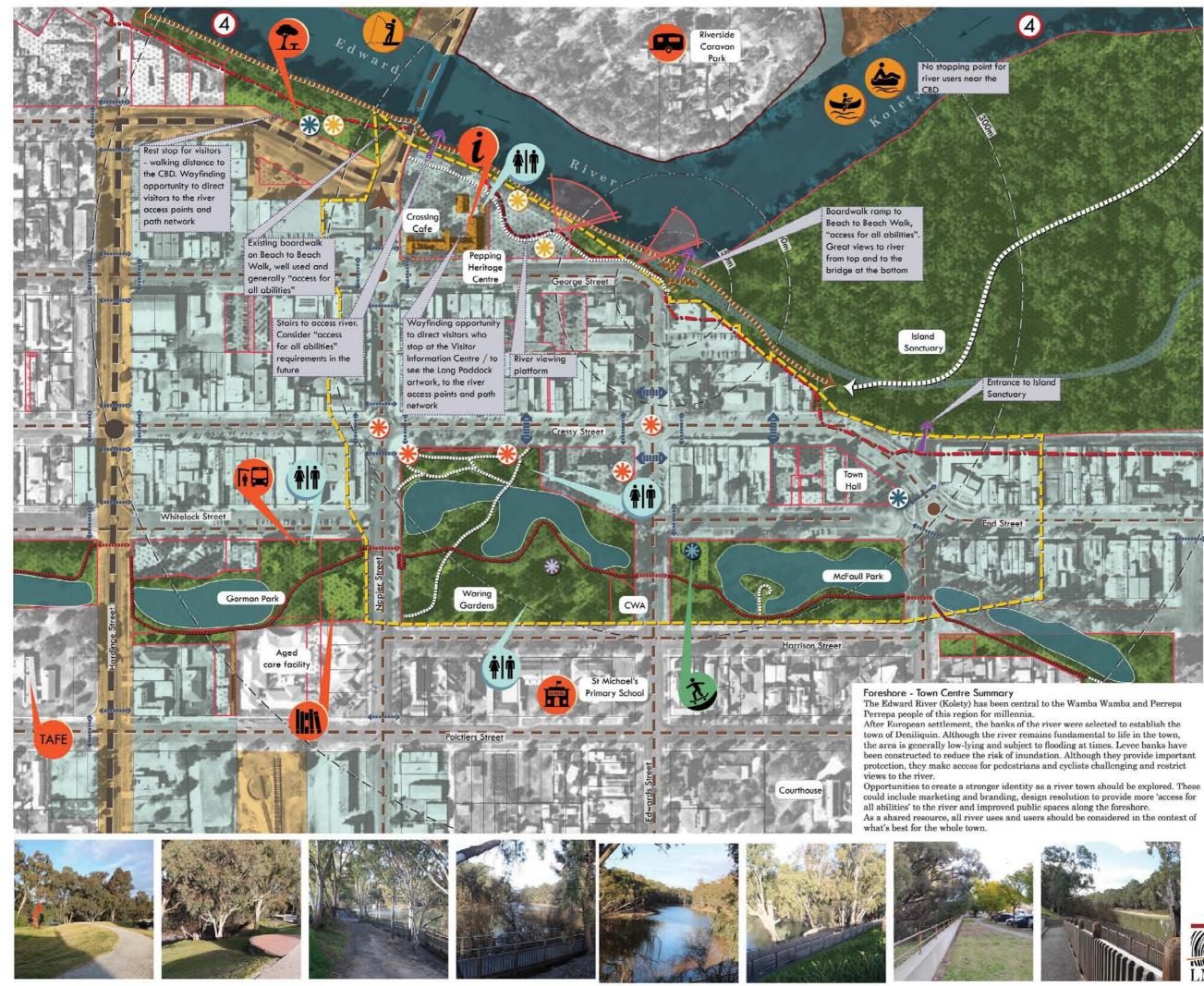
Existing C

Deni

Central

Project: Deniliquin Public Space Strategy Sheet: Opportunities & Constraints CBD Pian CBD Pian Scole: 1:1,500 @ AL Designed by: Draft Drawn by: GC Sept 2017









Leaend 62400 Main roads - - - Laneways 111111 不 \rightarrow Public land

B2 Business Zone **RE3** Public Recreation E1 National Parks SP2 Infrastructure W2 Recreational Waterways W1 Natural Waterway Lagoon system water body RMS Road - Cobb Highway Railway track Existing wall levee Existing earthen levee Heritage Conservation Area Heritage overlay area Heritage building Beach to Beach walking trail Beach to Beach walking boardwalk Existing walking/cycling trail Proposed walking/cycling trail Existing zebra crossing Existing main road crossings Proposed pram crossings Existing sculptures/ monuments Existing long paddock sculpture Existing entry flags Existing playground Existing recreation facilities Access to foreshore

Existing C

River

Front &

Centre



Project: Deniliquin Public Space Strategy Sheet. Opportunities & Constraints CBD - Foreshore Plan
 CDD - Forestore Film

 LM·LA
 Scale:
 1:1,500 @ A1 | Designed by:

 Draft
 Draft
 Drown by:
 GC Sept 2017

DEN

Existing Conditions



Eli Brown Park (Fish Park) Werrpanakata' (fishing place)



Nater quality: Park includes gross pollutan trap and has recently had new planting and fish ntroduced.

Opportunities: Social inclusion, skills building and education Constraints/Issues: No path network

Current quality of Public Space: Presents well, fishing platforms and recent planting create welcoming and heathy space close to town. Strong sense of community ownership



child care facility and aged care facility. Water quality: Unknown. Beginning of N/W lagoon system

Opportunities: Proposed new child care extension. Possibility of integration of child care and aged care programs. Constraints/Issues: Water body takes up most

of the park space. Children close to large water body. Design resolution required Current quality of Public Space: No path system and large water body make area seems

un-welcoming to enter



spot. Existing picnic tables. Bird watching hide and information about local flora and fauna. Outdoor classroom

Water quality: Low water levels. Sedimentation pond. Stocked with pygmy perch **Opportunities:** better path connections Constraints/Issues: Water level and lagoon functionality. Heritage overlay over park. Current quality of Public Space: Planting and quiet seating area make space feel welcoming. Skate park and rest of McFaull park feel disconnected physically and socially

Deniliquin RSL Club Park



playground. visible from tennis courts Water quality: Lagoon system piped **Opportunities:** Refer to ERCOSS Constraints/Issues: Disconnects the lagoo Current quality of Public Space: Open space where children can play while family members

play sport.

outflow

Heritage Conservation Area 💻

Document Set ID: 39861 Version: 5, Version Date: 22/06/2018

THE REAL PROPERTY.

100

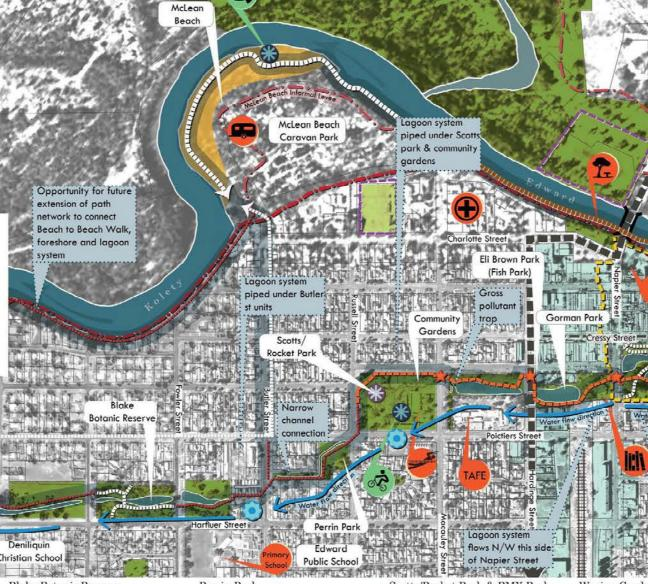
Lagoon & Park System Summary This is an interconnected system which links the town of Deniliquin to the Edward Riv-er - near the Lilypond the North/West end and near the Golf Course at the South/East end. The lagoon and park system provides a public space for people, water, plants and ani-mals in the heart of town. There are missing links in a number of areas currently. Overall, however, the system is well located and presents a range of opportunities to build more resilience in Deniliquin – environmentally, socially and economically. Exist-ing community involvement provides a strong foundation for further skill building, so-cial inclusion, and cohesion. Water filtration prior to discharge into the Edward River is currently very limited, however, there

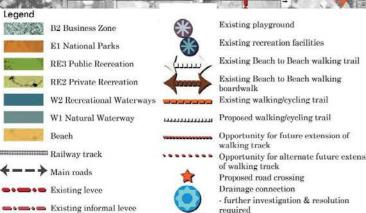
are opportunities to improve drainage function, water storage, and wa-ter quality. Some of the parks have paths but the system does not currently provide connected pe-destrian and cyclist paths. Connecting the paths would link to a number of existing and proposed tracks and trails in the region. Clear differentiation of each park would help to create a distinctly different identity and support a wider range of users. Some tree planting is carried out by ERC and community groups at times, however, an overall, ho-listic and proactive tree planting program hasn't been developed vet.

> Opportunity for future extension of path

network, land ownership

and space required to





Existing Beach to Beach walking trail Opportunity for future extension of

required

⇒ Water flow direction





Users/Program: Walkers and revegetation by community members

Water quality: Unknown, some rubbish in system evident

Opportunities: Social inclusion, skills building, further revegetation and education about indigenous species

Constraints/Issues: Path network in reserve doesn't connect to other lagoon parks. Current quality of Public Space: Indigenous species planting creates a distinct and valuable identity. Strong sense of community ownership



Users/Program: None Water quality: Unknown

Opportunities: Missing link in Lagoon park system. Upgrades to swale and surrounding park with path network could connect the whole aaoon system.

Constraints/Issues: Safety concerns noted from deep swale.

Current quality of Public Space: Unappealing park with fence. Doesn't invite entry or use



Scotts/Rocket Park & BMX Park

A GET LEVEL

and 12, families

Water quality: Lagoon system piped **Opportunities:** Potential for destination playground (refer ERCOSS) with family facilities and high quality play experience Constraints/Issues: Some of the play equipment does not meet safety standards.

Current quality of Public Space: Great retro play equipment. Area very open with little shade. Strong sense of community ownership and social and cultural connection to this park



Waring Garden

Living Lagoons CBD plan

spot. 2-4 year old play space. Water quality: Unknown

Opportunities: Better integration with CBD, refer

McFaull Parl

Primary Schoo

Constraints/Issues: Play space is out dated and not very welcoming, fence around could easily be climbed by children. Some garden beds look tired and path network is limited and doesn't connect main points of interest. Peacock shelter. Heritage overlay over gardens.

Current quality of Public Space: Ornamental, botanical garden type space with great large trees, plenty of shade.

flows S/F this side

of Napier Street

Riverside

Caravar

Park

Waring

Garde

Mathews Park

- Water quality: Unknown, lagoon outflow to Tarangle creek
- **Opportunities:** Strengthen walking gateway through to golf course. Treat water before
- Constraints/Issues: Low visibility and lack of
- Current quality of Public Space: low



Willoughby's Beach

Lagoon system piped under Tennis court & Bowls club

Deniliquin RSL Club Park

Tennis Courts Water RSL Bowls Club J P Burchfield **Junior Park**

Bowling Club

Mathews

Park

agoon system outflows

through cuvert in levee to river. During high risk flood season, flood aates are closed and lagoon outflow is pumped over levee

High School TAB SHEET STREET ST. O. T. I P Burchfield Park

Island

Sanctuary

Users/Program: Picnics, informal active

recreation and passive open space Water quality: Low water levels. Some shaping

of lagoons for water quality improvements. **Opportunities:** Maintain and enhance identity Constraints/Issues: lagoon functionality Current quality of Public Space: Simple welcoming space with big trees, great shade and well maintained lawn.

DFN Project: Deniliquin Public Space Strategy Sheet: Opportunities & Constraints Lagoon & Parks Plan Scale: 1:5,000 @ A1 | Designed by: Revision: Draft | Drown by: GC Sept 2017



Version: 5, Version Date: 22/06/2018



Legend

1. 1. 1.

Existing Co Living Lagoons

B2 Business Zone **RE3** Public Recreation E1 National Parks SP2 Infrastructure W2 Recreational Waterways W1 Natural Waterway Lagoon system water body RMS Road - Cobb Highway Main roads - - Laneways Railway track Existing wall levee Existing earthen levee Heritage Conservation Area Heritage overlay area Heritage building Beach to Beach walking trail Beach to Beach walking boardwalk Existing walking/cycling trail Proposed walking/cycling trail - SCC Existing zebra crossing Existing main road crossings Proposed pram crossings - SCC Existing sculptures/ monuments Existing long paddock sculpture Existing entry flags Existing playground Existing recreation facilities Waring Gardens wall Park feature



Project: Deniliquin Public Space Strategy Sheet. Opportunities & Constraints CBD - Parks & Lagoons Plan LM·LA Scale: 1:1,500 @ A1 Designed by: Draft Draft Draft CC Sept 2017

Deniliquin Public Space Strategy						DPS	S Pro	je c ts	
Project feedback matrix Community Feedback/comments received Every comment received has been carefully considered in the context of an overall vision for Deniliquin, individual strategies and / or individual plans.					Welcome to Deni	Deni Central	River Front & Centre	Living Lagoons	Strategy /Vision
	Date received	Feedback source	Plan / Strategy / Both	Topic				<u> </u>	
Make provision for mobility scoters for aging population	16.08.17	Project HQ - Wall	Strategy	Aged care				<u> </u>	┼──
		survey						<u> </u>	
Retirement village	13.09.17	Project HQ - Wall survey	Strategy	Aged care					
Aged care - pilot project completed to test shared caring model. No stats available but anecdotally benefits to both were great. Ratios were challenging. Could be integrated with 'out of gate' excursions, link to public spaces and community, would need more pathways	16.08.17	Project Launch - conversation	Strategy	Aged care					
An art space would be good for town.	13.09.17	Online DPSS survey	Strategy	Arts & culture					1
Strong sense of place and the significance of arts and culture in the future of the development of the community. This includes the significance of the indigenous heritage and the importance of the environment	18.09.17	Online DPSS survey	Strategy	Arts & culture					
Arts precinct in end st	13.09.17	Project HQ - Wall survey	Both	Arts & culture					
Public art through our open spaces. Get photos from historical society, place in paths	16.08.17	Project HQ - Wall survey	Strategy	Arts & culture					
3D murals or images along the concrete levee bank panels	16.08.17	Project HQ - Wall	Strategy	Arts & culture					1
Arts and culture is tourism	16.08.17	survey Project HQ - Wall	Strategy	Arts & culture					
A regional hub for arts and culture excellence. Vibrant community engagement economic development	16.08.17	survey Project HQ - Wall survey	Strategy	Arts & culture					
Redevelop old community centre as cultural space	16.08.17	Project HQ - Wall	Strategy	Arts & culture					
Vital to develop an arts / cultural precinct	16.08.17	survey Project HQ - Wall	Strategy	Arts & culture					<u> </u>
Develop outdoor arts space	16.08.17	survey Project HQ - Wall survey	Strategy	Arts & culture					
Well maybe a art decoration but instead of doing it in adult style make it street art	16.08.17	Project HQ - Wall survey	Strategy	Arts & culture					
A gallery space and embedded sculpture in open spaces	04.09.17	Project HQ - Wall survey	Strategy	Arts & culture					
More legal graffiti areas	04.09.17	Project HQ - Wall survey	Strategy	Arts & culture					
A cultural facility that tells our stories ie. Indigenous stories, history of irrigation, history of stock routes, geological history river etc.	04.09.17	Project HQ - Wall survey	Strategy	Arts & culture					-
Arts & culture is tourism	04.09.17	Project HQ - Wall survey	Strategy	Arts & culture					
More art in the main street and other places.	04.09.17	Project HQ - Wall	Strategy	Arts & culture					1
Mural on water tower near Scott's park	04.09.17	survey Project HQ - Wall survey	Strategy	Arts & culture					1
Community hub & arts precinct.	13.09.17	Project HQ - Wall	Strategy	Arts & culture					1
Arts and Culture expo - regional event	13.09.17	survey Project HQ - Wall	Strategy	Arts & culture					<u>†</u>
Cultural heritage trail, old buildings, Aboriginal elders tour to talk about what it was like	13.09.17	survey Project HQ - Wall survey	Strategy	Arts & culture				<u> </u>	
Sculpture along river + mindfulness	14.09.17	Project HQ - Wall	Strategy	Arts & culture					

Deniliquin Public Space Strategy						DPS	S Pro	ects	
Community Feedback/comments received Every comment received has been carefully considered in the context of an overall vision for Deniliquin, individual strategies and / or individual plans.					Welcome to Deni	Deni Central	River Front & Centre	Living Lagoons	Ctratogy Wision
	Date received	Feedback source	Plan / Strategy / Both	Topic					
Community hub and arts precinct that celebrates the diversity of art and culture	14.09.17	Project HQ - Wall	Strategy	Arts & culture					
Arts Precinct. Cultural tourism	16.08.17	survey Project Launch - conversation	Strategy	Arts & culture					-
South West Music - active group, have a space at old Purtills depot.	16.08.17	Project Launch - conversation	Strategy	Arts & culture					1
Arts and culture - building on river which encompasses the river and open up to it our assets	26.09.17	Project HQ - Wall survey	Strategy	Arts & Culture					1
Modern art gallery on river linked to Peppin & historical society	26.09.17	Project HQ - Wall survey	Strategy	Arts & Culture					
When focusing specifically on public space, I'd say we need to take much better care of our buildings, mainly the Deniliquin Town Hall, which used to be a brilliant space, and the Multi-Arts Centre.	06.10.17	Online DPSS survey	Both	Arts & Culture					
More street art.	20.11.17	Project HQ - Wall survey - Welcome to Deni	Strategy	Arts & Culture					
Introduce an art / cultural space that promotes our identity. Improve the 'aged' old museum – re-invent the space and	20.11.17	Project HQ - Wall	Strategy	Arts & Culture					
tell our wide regions stores ie history irrigation, stock routes, indigenous history etc. Project images on wheat silo and water tower. Tell our stories!	20.11.17	survey - Deni Central Project HQ - Wall	Strategy	Arts & Culture					
Revamp – Peppin Heritage Centre. Send existing exhibitions to Conargo → sheep station area. Create an Arts, Cultural Creative Centre. Build upon what we have in Peppin Centre. Spaces to tell our <u>stories</u> and hold exhibitions.	20.11.17	survey - Deni Central Project HQ - Wall survey - Deni Central	Strategy	Arts & Culture					
Peppin Heritage Centre to be upgraded. Existing museum (limited) displays very old and only displays a small piece of our heritage – transfer to Conargo where the wool industry exists.	20.11.17	Project HQ - Wall survey - Deni Central	Strategy	Arts & Culture					
	20.11.17	Project HQ - Wall survey - Living Lagoons	Strategy	Arts & Culture					
Putting hedges out the front of BMX park and putting a gate and remove what we have now because it can be hard to get into the actual BMX park	16.08.17	Project HQ - Wall survey	ERCOSS	вмх					
A few Benches (at BMX/Scotts park) for adults to sit and watch their kids	16.08.17	Project HQ - Wall survey	ERCOSS	вмх					
Letting people know! Advertising we can get people going (to BMX/Scotts park)	16.08.17	Project HQ - Wall survey	ERCOSS	вмх					
Holding a (BMX) comp every two moths for 11,12,13,14,15,16,17,18 year old's	16.08.17	Project HQ - Wall survey	ERCOSS	вмх					
A slide from the top of the rocket. And monkey bars, fireman's pole, rock wall, swings, maze	16.08.17	Project HQ - Wall survey	ERCOSS	вмх					
Rebuild BMX track next to pool	04.09.17	Project HQ - Wall survey	ERCOSS	вмх					
Fix BMX park	04.09.17	Project HQ - Wall survey	ERCOSS	вмх					
Bitumen pump track - Dirt box-jumps	04.09.17	Project HQ - Wall survey	ERCOSS	вмх					
BMX track committee for High School. High School working -bee group. School kids consulted	04.09.17	Project HQ - Wall survey	ERCOSS	вмх					
School kids incorporated and involved in the rebuild of the BMX park	04.09.17	Project HQ - Wall	ERCOSS	вмх					

Deniliquin Public Space Strategy						DPS	S Pro	ects	
Community Feedback/comments received Every comment received has been carefully considered in the context of an overall vision for Deniliquin, individual strategies and / or individual plans.					Welcome to Deni	Deni Central	River Front & Centre	Living Lagoons	Strateav /Vision
	Date received	Feedback source	Plan / Strategy / Both	Topic					
		_		•					<u> </u>
Deni Childcare Centre - proposed expansion of building and playground space. Opportunity to explore integration with Open Space, particularly Gorman Park. Note interface with existing water body will require further resolution.	21.08.17	Email	Plan	Childcare					
Childcare - proposed extension, additional parking, extra playspace / natural playspace	16.08.17	Project Launch - conversation	Both	Childcare					
Re-establish Island Sanctuary committee	16.08.17	Project HQ - Wall survey	Strategy	Community development					
Adequate services fort disabled community, especially childrenOT - Speech - Physio - Music therapy	13.09.17	Project HQ - Wall survey	Strategy	Community development					1
Better community mental health	14.09.17	Project HQ - Wall survey	Strategy	Community development					
mental health' gym near physical gym equipment at the river	14.09.17	Project HQ - Wall	Strategy	Community development					
Love the Library! Great team, great space. Ensure they have funding to grow, become even more of a community space and can continue running outreach/partnership projects	26.09.17	survey Project HQ - Wall survey	Strategy	Community Development					
Welcome to town dinners - like they do in Coolamon	26.09.17	Project HQ - Wall	Strategy	Community Development					
A 'special' place to promote Mental health through promoting Mindfulness, meditation etc. Set up near and to compliment the Physical gyms equipment along the river. Mental health promoting exercise/ activities needs to be top priority.	26.09.17	survey Project HQ - Wall survey	Strategy	Community Development					
Dog park	04.09.17	Project HQ - Wall survey	ERCOSS	Dog park					
Dedicated dog park - off leash area for residents with dogs	04.09.17	Project HQ - Wall survey	ERCOSS	Dog park					
How great would it be if we had a safe and secure dog park with activities and obstacles for their mental and physical stimulation (off leash) (the one in Bendigo is cool)	26.09.17	Project HQ - Wall survey	ERCOSS	Dog Park					
Dog watering points throughout Deni. Encourage people to bring pets to Deni.	20.11.17	Project HQ - Wall survey	Strategy	Dogs & cyclists					
Consolidation of our licenced clubs to ensure that they remain viable	13.09.17	Online DPSS survey	Strategy	Economic					
More variety of shops	13.09.17	Online DPSS survey	Strategy	Economic					
Need - more variety of products in shops to stop people going out of town to shop.	04.09.17	Project HQ - Wall survey	Strategy	Economic					
Manufacturing industry - textile factory - making yarns and fabric. Alternative to rice mill and abattoirs	13.09.17	Project HQ - Wall survey	Strategy	Economic					
Deni lacks tradesmen	27.09.17	Business Chamber breakfast	Strategy	Economic					
l would like to see more Industry in Deniliquin as well as a boost in retail, would love not to have to travel out of Deniliquin if I need something	06.10.17	Online DPSS survey	Strategy	Economic					
Council needs to completely review the way it treats our small businesses. Look at that business levy - All of it thrown into promoting the place, but no strategy behind it, and not one dollar spent on helping business operators. Tourism is so important to our regional economy, but surely your efforts would be better spent on actually helping businesses (particularly new businesses and new business owners) the skills they need to keep their doors open? How to market your business, how to write a business plan, how to prepare and implement a small business budget - Business levy funds should have been spent on helping ALL business owners, not just the caravan parks and accommodation providers.		Online DPSS survey - Welcome to Deni	Strategy	Economic					
Bigger better retailers in Deniliquin	06.10.17	Online DPSS survey - Deni Central	Strategy	Economic					1

Deniliquin Public Space Strategy						DPS	S Pro	je c ts	
Community Feedback/comments received Every comment received has been carefully considered in the context of an overall vision for Deniliquin, individual strategies and / or individual plans.					Welcome to Deni	Deni Central	River Front & Centre	Living Lagoons	Strategy/Vision
	Date received	Feedback source	Plan / Strategy / Both	Topic				<u> </u>	
Lower rent and investing in the appearance of the cbd	06.10.17	Online DPSS survey -	Strategy	Economic				<u> </u>	<u> </u>
sustainable industry, tourism, recreation, and incentives for small business.	06.10.17	Deni Central Online DPSS survey -	Strategy	Economic					<u> </u>
Rent reductions for new business, assistance in promotion of business, buy local policies for event holders (ute muster,	06.10.17	Deni Central Online DPSS survey -	Strategy	Economic					
cruising nationals, etc.) Encourage new industries into town. Jobs / growth ✓✓.	20.11.17	Deni Central Project HQ - Wall	Strategy	Economic					
Innovation hub / learning centre.	20.11.17	survey - Deni Central Project HQ - Wall	Strategy	Economic					
Local business to provide a better variety of product.	20.11.17	survey - Deni Central Project HQ - Wall	Strategy	Economic					
		survey - Deni Central						<u> </u>	
Support local jobs – SHOP LOCAL	20.11.17	Project HQ - Wall survey - Deni Central	Strategy	Economic					
Too many kangaroos in town, need to relocate some	04.09.17	Project HQ - Wall survey	Strategy	Environment					
Gardens on nature strips	04.09.17	Project HQ - Wall	Strategy	Environment					
Trees and weeds	13.09.17	Project HQ - Wall survey	Strategy	Environment					
Encourage gardens on the nature strip	13.09.17	Project HQ - Wall survey	Strategy	Environment					
'forest kit' in forest	14.09.17	Project HQ - Wall	Strategy	Environment					
Clean up creek behind Poictiers Street.	20.11.17	survey Project HQ - Wall	ERCOSS	Environment				<u> </u>	-
More public events, especially in Waring gardens, music and community events	16.08.17	survey Project HQ - Wall	Both	Events					
New event area with stage for events.	16.08.17	survey Project HQ - Wall	Strategy	Events	-				
A space for kids art, a kids art festival	16.08.17	survey Project HQ - Wall	Strategy	Events					<u> </u>
Improve focus on annual events - signage	16.08.17	Project HQ - Wall	Strategy	Events					
Open air outdoor cinema	04.09.17	survey Project HQ - Wall	Strategy	Events					
Bring back Blues fest (Byron Bay) to ute muster site	14.09.17	survey Project HQ - Wall	Strategy	Events				<u> </u>	
Incorporate indigenous colours/wording/images	16.08.17	survey Project HQ - Wall	Strategy	Indigenous				<u> </u>	<u> </u>
		survey		_					
Recognise the traditional owners of this area as is starting to happen (e.g. fish park, inter reach bus), work with traditional owner organisations to build a more inclusive accurate record – sculpture, mosaic, photos	14.09.17	Project HQ - Wall survey	Strategy	Indigenous					
Recognise heritage ie. Lawsons Syphon	16.08.17	Project HQ - Wall survey	Strategy	Interpretation					
North Tennis Club building was RAAF relocate to airport for museum	04.09.17	Project HQ - Wall	Strategy	Interpretation	1				
Have a ute museum shaped like an old ute, no use having it look like an ugly shed	14.09.17	Project HQ - Wall	Strategy	Interpretation					
Shared history and cultural values trails with interactive videos via QR codes	14.09.17	Project HQ - Wall survey	Strategy	Interpretation					

Deniliquin Public Space Strategy						DPS	S Pro	je c ts	
Community Feedback/comments received Every comment received has been carefully considered in the context of an overall vision for Deniliquin, individual strategies and / or individual plans.					Welcome to Deni	Deni Central	River Front & Centre	Living Lagoons	Strateav /Vision
	Date received	Feedback source	Plan / Strategy / Both	Topic					
nformation/photo poles. Like Pottinger Park	26.09.17	Project HQ - Wall	Both	Interpretation	_				+
Deni has some wonderful history to promote	27.09.17	survey Individual conversation	Strategy	Interpretation					-
larvest time – Napier Street needs to be open to b-doubles and road trains – much better for farmers. Silos were here before current landholders.	20.11.17	Project HQ - Wall survey - Welcome to Deni	Strategy	Interpretation					
Would like to see the Fish park with toilets where people could stop on the way through with information signs regarding he history of Deniliquin.	13.09.17	Online DPSS survey	Plan	Lagoons					
	04.09.17	Project HQ - Wall survey	Plan	Lagoons					
Rejuvenation of Gorman park lagoon	04.09.17	Project HQ - Wall survey	Plan	Lagoons					
errin Park – safety concern when water in drain – Ccl was going to pipe drain	14.09.17	Project HQ - Wall survey	Plan	Lagoons					
ake down the covers from the bird enclosure for starter's. It was a great place to take kids before, now it's just covered up. Obviously it'd be very costly to make all the lagoon areas look as nice as Waring Gardens, but I think in terms of ncreasing visitation, you'd get more bang for buck by doing that than spending it on giant screens and Moomba visits!	06.10.17	Online DPSS survey - Living Lagoons	Plan	Lagoons					
like the open spaces at Waring Gardens, so wouldn't support any additional playgrounds, but if the one that is there now needs replacing, than yes.	06.10.17	Online DPSS survey - Living Lagoons	Plan	Lagoons					
t needs something to make it as visit-worthy as Waring Gardens. (McFaull)	06.10.17	Online DPSS survey - Living Lagoons	Plan	Lagoons					
Basic, relaxed areas. Open area, shady tree, electric bbq and seating, a park for kids, good well maintained foot paths/bike paths, public water bubblers, etc.	06.10.17	Online DPSS survey - Living Lagoons	Plan	Lagoons					
Yes. Accessibility is everything. The easier it is to get there the more people will go. You need to engineer it so people go there thinking it's their idea when really it's subconsciously the only decision. The paths to areas you want people should be brighter, wider, better maintained, the grass greener, etc. Make the way appealing and people will follow it.	06.10.17	Online DPSS survey - Living Lagoons	Plan	Lagoons					
Better walkways and seating in the parks	06.10.17	Online DPSS survey - Living Lagoons	Plan	Lagoons					
Create a safe passage for ducks from park / lagoon to lagoon plus duck xing sign 🗸 🗸 .	20.11.17	Project HQ - Wall survey - Living Lagoons	plan	Lagoons					
Continue all the way out to Big 4 – lots of families stay there, connection to town, not just with roads and cars would attract more. (Lagoon Path Network)	20.11.17	Project HQ - Wall survey - Living Lagoons	Both	Lagoons					
ndangered frog habitat in lagoon.	20.11.17	Project HQ - Wall	Strategy	Lagoons					
(ES! Shared paths linking lagoons together with Beach to Beach and trails in forest.	20.11.17	Project HQ - Wall	Both	Lagoons					
Please consider closing the peacock cage. The conditions are appalling. We have so much birdlife to observe enjoying a free life.	20.11.17	Project HQ - Wall survey - Living Lagoons	Strategy	Lagoons					
.agoon needs a makeover – similar to Brown Park, Burchfield Park etc. (Gorman Park)	20.11.17	Project HQ - Wall	plan	Lagoons					
Walking tracks and plantings (Gorman Park)	20.11.17	Project HQ - Wall survey - Living Lagoons	plan	Lagoons					
Continue the landscaping of the lagoon system and identify reeds used in basket making by the indigenous people. Gorman Park)	20.11.17	Project HQ - Wall survey - Living Lagoons	Both	Lagoons					

Deniliquin Public Space Strategy						DPS	S Pro	je c ts	
Community Feedback/comments received Every comment received has been carefully considered in the context of an overall vision for Deniliquin, individual strategies and / or individual plans.					Welcome to Deni	Deni Central	River Front & Centre	Living Lagoons	Strategy/Vision
	Date received	Feedback source	Plan / Strategy / Both	Topic				 '	
Library needs re-inventing. Extend to install a café and civic art / cultural spaces with workshops. Needs to be open on weekends and supported by volunteers. An ACCC art / cultural / creative / centre! (Gorman Park)		Project HQ - Wall survey - Living Lagoons	Strategy	Lagoons					
Gardens around town are beautiful, should be taken care of. (Gorman Park)	20.11.17	Project HQ - Wall	plan	Lagoons					
	20.11.17	Project HQ - Wall survey - Living Lagoons	Both	Lagoons					
? Not sure how that would fit with skate park but open to the idea. (McFaul Park civic spaces)	20.11.17	Project HQ - Wall survey - Living Lagoons	Both	Lagoons					
This would be better in Gorman Park. (McFaul Park civic spaces)		Project HQ - Wall survey - Living Lagoons	Both	Lagoons					
Yes, it is outdated. Needs to be more diverse – suit more age groups not just a younger age group. (McFaul Park civic spaces)	20.11.17	Project HQ - Wall survey - Living Lagoons	Both	Lagoons					
Get rid of bird cage tin shed	16.08.17	Project HQ - Wall	Existing	Peacocks					
Investing in community pride submission to close bird closure due to ethical concerns was rejected 2/12/16	16.08.17	survey Project HQ - Wall	Plan	Peacocks					
Please relocate peacocks, poor things! 40 degree days too hot	16.08.17	survey Project HQ - Wall	Plan	Peacocks					
Make the aviary in waring gardens bigger – great for families and the kids love the peacocks	04.09.17	survey Project HQ - Wall survey	Plan	Peacocks					
Hessian bag over aviary - no explanation	04.09.17	Project HQ - Wall	Plan	Peacocks					
Improve the peacock enclosure in Waring Gardens	14.09.17	survey Project HQ - Wall	Plan	Peacocks					
Concern about welfare / living conditions of peacocks in cage at Waring Gardens - not considered to meet current welfare expectations	16.08.17	survey Project Launch - conversation	Plan	Peacocks					
Please remove birds and bird enclosure from Waring Gardens it is not necessary in this present time to have animals cages so they can be gawked at	26.09.17	Project HQ - Wall	Both	Peacocks					
Linkages - bike tracks etc	16.08.17	survey Project HQ - Wall survey	Both	Pedestrians & cyclists					
Bike track next to pool	04.09.17	Project HQ - Wall survey	Both	Pedestrians & cyclists					
river bike track	13.09.17	Project HQ - Wall	Both	Pedestrians & cyclists					
Suspension bridge for walkers over River connecting Forest/Willoughby's to north Deni	14.09.17	survey Project HQ - Wall survey	Both	Pedestrians & cyclists					
A walking track / bike track. North Deni to South Deni	04.09.17	Project HQ - Wall survey	Strategy	Pedestrians & cyclists					
A wide radius of cycling paths around Deni	04.09.17	Project HQ - Wall	Strategy	Pedestrians & cyclists					
Walking track with complete loops. Different lengths for different occasions. Wayfinding maps with distances marked.	16.08.17	survey Project Launch - conversation	Both	Pedestrians & cyclists					
Bikes / cyling - growth area	16.08.17	Project Launch -	Both	Pedestrians & cyclists					
Beach to beach walk is very successful	16.08.17	conversation Project Launch -	Both	Pedestrians & cyclists					
Bike Trails - 30kms of bike track in already. Funding received from NPWS to produce plan and start signage. Will be	16.08.17	conversation Project Launch -	Both	Pedestrians & cyclists				├ ──┤	
better than 5 Mile (Moama). Joint ERC, NPWS & Service Clubs project. Date: 22/06/2018		conversation						<u> </u>	L

Document Set ID: 39861 Version: 5, Version Date: 22/06/2018

Deniliquin Public Space Strategy						DPS	S Pro	ects	
Community Feedback/comments received Every comment received has been carefully considered in the context of an overall vision for Deniliquin, individual strategies and / or individual plans.					Welcome to Deni	Deni Central	River Front & Centre	Living Lagoons	Strategy/Vision
	Date received	Feedback source	Plan / Strategy / Both	Topic					
I would love to see the space we have around Deni, along the sides of our streets & roads utilised for bike / foot paths. I would like to think anyone of us, child or adult could jump on a push bike (or walk/run) from the boat club, to Lawson Syphon boat ramp, Big 4 caravan park, over North possibly as far as the ute muster site, out to the pony club, to school, basketball stadiumanywhere, all paths lead to somewhere around Deni. No matter your destination, you can go by bike! This is something I see great for kids but also help get us adults active & create more opportunities for family outings especially in winter for people that aren't into Netball or Footy.	21.09.17	Email to ERC	Strategy	Pedestrians & cyclists					
Extensive lighting along walking tracks	26.09.17	Project HQ - Wall survey	Plan	Pedestrians & cyclists					
Time and distance markers along access tracks. Water station also on this track	26.09.17	Project HQ - Wall survey	Both	Pedestrians & cyclists					
Over taking lanes on bike tracks	26.09.17	Project HQ - Wall survey	Plan	Pedestrians & cyclists					
Large tiled walking promenade	26.09.17	Project HQ - Wall survey	Plan	Pedestrians & cyclists					ĺ
Walk into browns beach - make it publicly known/available	26.09.17	Project HQ - Wall survey	Plan	Pedestrians & cyclists					ĺ
Bike/Pedestrian crossing over river	26.09.17	Community event 2	Plan	Pedestrians & cyclists					[
Pedestrian crossings.	20.11.17	Project HQ - Wall survey	Strategy	Pedestrians & cyclists					
Path connections through town for walking, cycling with kids. Beach to beach is fantastic, linking other features and parks a must. Love the proposed walking / cycling trail, would love to see it continue, connecting North Deniliquin. It's not so friendly pedestrian access over bridge, would be nice to see it more in more ???????	20.11.17	Project HQ - Wall survey - River Front & Centre	Plan	Pedestrians & cyclists					
Shared bike / pedestrian paths, connectivity, themes for each lagoon area. Improved water quality, all ability access, trees (avenues of trees)	20.11.17	Project HQ - Wall survey - Living Lagoons	Both	Pedestrians & cyclists					
Improve play near the lunch area	16.08.17	Project HQ - Wall survey	Strategy	Play					
The waring gardens playground needs to be bigger	16.08.17	Project HQ - Wall survey	Plan	Play					
Move skate park from town to Scotts park/pool area	13.09.17	Project HQ - Wall survey	Plan	Play					
When we travelled North Island NZ - they have a big focus on destination playgrounds. My kids particularly loved the mouse wheel	04.09.17	Project HQ - Wall survey	Strategy	Play					
Playing courts for the North use of the hall for all groups - Possible double use for courts	04.09.17	Project HQ - Wall survey	Strategy	Play					
Interpretive playground planned at airport - focused on aviation	04.09.17	Project HQ - Wall survey	Strategy	Play					
A central, well designed 'natural', all abilities playgroundnear library?	04.09.17	Project HQ - Wall survey	Strategy	Play					
Just some space so we can run around	13.09.17	Project HQ - Wall survey	Strategy	Play					
Sensory garden or sensory playground	13.09.17	Project HQ - Wall survey	Strategy	Play					
We need a interactive fountain	26.09.17	Community event 2	Plan	Play					
Heat both middle sized and baby pool so its not too cold for children to swim in summer as it is now	14.09.17	Project HQ - Wall survey	ERCOSS	Pool					
Child safety around water should be of extreme priority in the community. This has not I feel been the case so far. My child had blue lips and it was the middle of summer 9861	14.09.17	Project HQ - Wall survey	ERCOSS	Pool					
9861 Date: 22/06/2018									

Deniliquin Public Space Strategy						DPS	S Pro	jects	
Community Feedback/comments received Every comment received has been carefully considered in the context of an overall vision for Deniliquin, individual strategies and / or individual plans.					Welcome to Deni	Deni Central	River Front & Centre	Living Lagoons	Strateay /Vision
	Date received	Feedback source	Plan / Strategy / Both	Topic					<u> </u>
Heat the pool so our children can swim in it and not freeze	14.09.17	Project HQ - Wall	ERCOSS	Pool					<u> </u>
Upgraded play parks and gardens	13.09.17	survey Online DPSS survey	Strategy	Public assets					<u> </u>
Infrastructure to bring families to town that is free to use (Splash Park etc.)	13.09.17	Online DPSS survey	Strategy	Public assets	+				
Maintain what we have and not create too much we can't sustain to maintain/fund into the long term future.	15.09.17	Online DPSS survey	Strategy	Public assets	+			<u> </u>	
Tidy up the community garden - be more like the ones in the UK	04.09.17	Project HQ - Wall survey	Both	Public assets					
Too many parks/open spaces. We need to ace a few, invest in them, maintain them.	04.09.17	Project HQ - Wall survey	ERCOSS	Public assets					
Packenham st pump station - develop as a park	04.09.17	Project HQ - Wall survey	ERCOSS	Public assets					
Park in Robertson crescent Needs - more seating - upgrade the very well used by families - shaded shelter. This is a great park in need of upgrading	04.09.17	Project HQ - Wall survey	ERCOSS	Public assets					
North tennis courts - should have received ccl funding. Needs funding!!	04.09.17	Project HQ - Wall survey	ERCOSS	Public assets					
North tennis courts - good community area/courts	04.09.17	Project HQ - Wall survey	ERCOSS	Public assets					
Remove high maintenance plants eg. Roses	16.08.17	Project HQ - Wall survey	Strategy	Public assets					
Entries to town	16.08.17	Project HQ - Wall survey	Plan	Public assets					
Close info bay on Cobb Hwy. New info bay/rest area/playground/toilets in Crispe st	04.09.17	Project HQ - Wall survey	Plan	Public assets					
Telegraph poles. Remove and put underground in Cressy & Napier st	04.09.17	Project HQ - Wall survey	Plan	Public assets					
Nesbit Bequest needs to be identified as Council land - public access	04.09.17	Project HQ - Wall survey	Plan	Public assets					
I don't want to see vandals so as the council you need to make a plan against them	16.08.17	Project HQ - Wall survey	Strategy	Public assets					
Please view and fix faded and damaged road signs as they look unsightly and could pose a danger to pedestrians and drivers		Project HQ - Wall survey	Strategy	Public assets					<u> </u>
A kangaroo warning sign on Lawson syphon road to prevent accidents	04.09.17	Project HQ - Wall survey	Strategy	Public assets					<u> </u>
Fix the drains	04.09.17	Project HQ - Wall survey	Strategy	Public assets					<u> </u>
Trees need watering - Nature strip trees attract birds	04.09.17	Project HQ - Wall survey	Strategy	Public assets					<u> </u>
Bridge needs cleaning	04.09.17	Project HQ - Wall survey	Strategy	Public assets					<u> </u>
Fix the public buildings around town. No Modern buildings	13.09.17	Project HQ - Wall survey	Strategy	Public assets					<u> </u>
Use recycled material for outdoor equipment e.g. seating, fences, paving, kerb and channel, bins	14.09.17	Project HQ - Wall survey	Strategy	Public assets					
What makes us unique?? Eg. Seating around town. Don't just do metal	26.09.17	Project HQ - Wall survey	Strategy	Public Assets					<u> </u>
Yearly bridge clean, not necessarily painting, maybe just a good pressure washing.	26.09.17	Project HQ - Wall survey	Strategy	Public Assets					

Deniliquin Public Space Strategy						DPS	S Proj	je c ts	
Community Feedback/comments received Every comment received has been carefully considered in the context of an overall vision for Deniliquin, individual strategies and / or individual plans.					Welcome to Deni	Deni Central	River Front & Centre	Living Lagoons	Strategy/Vision
	Date received	Feedback source	Plan / Strategy / Both	Topic					
Fruit trees on nature strips rather than peppercorn trees. Fruit for the community	26.09.17	Project HQ - Wall	Plan	Public Assets					
Roads entering south of Deni – poor condition – upgrade.	20.11.17	survey Project HQ - Wall	Strategy	Public Assets					
National bridge and Brick Kiln bridge need cleaning and painting – all bridges.	20.11.17	survey Project HQ - Wall	Strategy	Public Assets					
		survey - Welcome to							
Take down redundant signage.	20.11.17	Deni Project HQ - Wall	Strategy	Public Assets					
Signage policy to restrict the size of shop signage so it's uniform and neat.	20.11.17	survey - Deni Central Project HQ - Wall	Strategy	Public Assets					
Clean the National Bridge, a yearly pressure wash would make a huge difference.	20.11.17	survey - Deni Central Project HQ - Wall	Strategy	Public Assets					
Paint bridge one colour (grey) or grey black so dirt doesn't show as much.	20.11.17	survey - Deni Central Project HQ - Wall	Strategy	Public Assets					
Consolidation of our sporting facilities	13.09.17	survey - Deni Central Online DPSS survey	ERCOSS	Recreation					
Bowling alley	04.09.17	Project HQ - Wall	ERCOSS	Recreation					
Indoor 25m pool	04.09.17	survey Project HQ - Wall	ERCOSS	Recreation					
		survey	ERCOSS						
Need a half basketball court in Park - Henry st west end	04.09.17	Project HQ - Wall survey		Recreation					
'destination' like playground with low hanging flying fox like the one at Wallan and we need to extend, not change the rocket park playground	14.09.17	Project HQ - Wall survey	ERCOSS	Recreation					
Need some winter active recreation	27.09.17	Business Chamber breakfast	Strategy	Recreation					
I would like to see proper maintenance and repairs to the parks in the western end of town. As the sites would not be deemed safe and residents have to do cleaning and other duties that council don't do. Tennant Park includes a swing that is not stable. Slide being taken away but no guard rail put in its place and other work needed including a worn out cricket net that children only use to climb. I would like to see these parks not being such an eyesore and being a place where people would like to relax and enjoy time in these locations.	03.10.17	Oursay Website	ERCOSS	Recreation					
A marina / mooring development on the river in the CBD	13.09.17	Online DPSS survey	Plan	River					
I would love to see the beautiful river better utilised. It is such a draw card for the town it would be great to see a cafe/bar with river views.	13.09.17	Online DPSS survey	Plan	River					
Usage of the river front - clubs, bar, cafe Children's playground	13.09.17	Online DPSS survey	Plan	River					
Understand the values when the river is low as well as high	16.08.17	Project HQ - Wall survey	Plan	River					
Wakeboard park	04.09.17	Project HQ - Wall survey	Plan	River					
Protect the tree at the rear of Peppin Heritage centre adjacent to the B2B walk	04.09.17	Project HQ - Wall	Plan	River					
Café at Mcleans	04.09.17	survey Project HQ - Wall	Plan	River					
Mobile cake and coffee on the river	04.09.17	survey Project HQ - Wall	Plan	River					
Removal of willows in River and parks	04.09.17	survey Project HQ - Wall	Plan	River					
39861		survey							

Deniliquin Public Space Strategy						DPS	S Proj	je c ts	
Community Feedback/comments received Every comment received has been carefully considered in the context of an overall vision for Deniliquin, individual strategies and / or individual plans.					Welcome to Deni	Deni Central	River Front & Centre	Living Lagoons	Strategy/Vision
	Date received	Feedback source	Plan / Strategy / Both	Topic					
Overcome the barrier that is the levee bank - which separates the town/tourism opportunities form the river which is one		Project HQ - Wall	Plan	River					
of our greatest open spaces Clearer river access signage	04.09.17	survey Project HQ - Wall	Plan	River					<u> </u>
		survey							<u> </u>
George st - land in front of river eroded - should be rocked/maintained	13.09.17	Project HQ - Wall survey	Plan	River					
Replace damaged egret on island sanctuary	13.09.17	Project HQ - Wall	Plan	River					
Public/temporary mooring along river for visitors	13.09.17	survey Project HQ - Wall	Plan	River					<u> </u>
lilo/gummy ramp for floating down river	13.09.17	survey Project HQ - Wall	Plan	River					<u> </u>
		survey							<u> </u>
Sloane street boat ramp improvements difficult to launch from, make it a park	14.09.17	Project HQ - Wall survey	Plan	River					
Bank stairs at Peppin centre too steep	27.09.17	Business Chamber breakfast	Plan	River					
Improve swimming at Mclean beach with a pontoon	26.09.17	Community event 2	Both	River					
River front is prime real estate - should be a positive space	26.09.17	Community event 2	Both	River					
Kayak launch point at Lawsons Syphon	26.09.17	Community event 2	Plan	River					
The River should be celebrated - Council has done some great work with the gym equipment there, but more could be done in terms of opening up the River and the Island Sanctuary and making it more usable and accessible for small events and as a community meeting place.	06.10.17	Online DPSS survey	Strategy	River					
Yes! It's a shame that Echuca, Swan Hill and Yarrawonga all really promote their locations on the Murray and we don't promote our position on the Edward. In saying that, we need the infrastructure on our River (which we're lacking).	06.10.17	Online DPSS survey - River Front & Centre	Strategy	River					
Rip down the obstructions, advertise it, put the shared public spaces near it. Socially engineer the river into people's daily lives by putting things near it that they want or need to go to as part of other daily activities. People attract	06.10.17	Online DPSS survey - River Front & Centre	Both	River					
people. By making the area look popular and busy, more people will go. The cbd needs a better relationship with the river	06.10.17	Online DPSS survey -	Both	River					──
		River Front & Centre	both	River					
Clean and inviting. (Foreshore)	06.10.17	Online DPSS survey - River Front & Centre	Both	River					
Just tidy all the rubbish up. (Foreshore)	06.10.17	Online DPSS survey -	Both	River					
Parks, light slopes and flat areas for swimming, some timbered areas away from the swimming areas for fishing,	06.10.17	River Front & Centre Online DPSS survey -	Plan	River					<u> </u>
boating etc. (Foreshore) Make it visible. Improve the ute on the pole rest area and turf the SES building for a start. Open the space up	06.10.17	River Front & Centre Online DPSS survey -	Plan	River					──
(Foreshore)		River Front & Centre							
Like any of the towns on the Murray - Meeting places, eating places, recreational places along the River	06.10.17	Online DPSS survey - River Front & Centre	Plan	River					
More infrastructure - Beyond the gym equipment and the actual Walkway itself, what's there?	06.10.17	Online DPSS survey -	Plan	River	1				1
Yes but there is much more! Develop passive recreational opportunities.(River)	20.11.17	River Front & Centre Project HQ - Wall survey - River Front &	Strategy	River					
Deni is a rural town surviving on the Edward River. It should be seen embracing the river, creating a cool and green environment.	20.11.17	Centre Project HQ - Wall survey - River Front &	Strategy	River					
9861		Centre			1				

Deniliquin Public Space Strategy						DPS	S Pro	je c ts	
Community Feedback/comments received Every comment received has been carefully considered in the context of an overall vision for Deniliquin, individual strategies and / or individual plans.					Welcome to Deni	Deni Central	River Front & Centre	Living Lagoons	Strategy/Vision
	Date received	Feedback source	Plan / Strategy / Both	Topic				<u> </u>	
Zone off swimming areas in Memorial National Park from camping. Maximise use of river frontage areas for beach	20.11.17	Project HQ - Wall	Plan	River					
swimming. No boats are here.	20.11.17	survey - River Front & Centre	rian	Kivei					
Safe swim area needed at McLean's. Maybe one at Willoughby's beach.	20.11.17	Project HQ - Wall survey - River Front & Centre	Both	River					
River walk signs need to be seen. Bollards / a safe children swim area reinstated at McLeans beach.	20.11.17	Project HQ - Wall survey - River Front & Centre	Both	River					
Share the river with walking and bike riding track signs. Connect walking tracks ie the lagoon system.	20.11.17	Project HQ - Wall survey - River Front & Centre	Both	River					
"Clean up" days along the river to clean up the foreshore.	20.11.17	Project HQ - Wall survey - River Front & Centre	Strategy	River					
Public Marina Edward River Oval.	20.11.17	Project HQ - Wall survey - River Front & Centre	Both	River					
Beach to beach walk on north side of river.	20.11.17	Project HQ - Wall survey - River Front & Centre	Both	River					
Accessible in more public places. (river)	20.11.17	Project HQ - Wall survey - River Front & Centre	Both	River					
Free of debris (sticks, fallen trees) (river)	20.11.17	Project HQ - Wall survey - River Front & Centre	Strategy	River					
Signage – Incorporate history into existing features. Eg as per Flood Study recommends show markers on bridge or posts of where past floods got to.	20.11.17	Project HQ - Wall survey - River Front & Centre	Strategy	River			-		
On our beautiful river boardwalk we need signs informing owners to pick up their dogs poo and dispensers of bags to pick up dog poo. VV	20.11.17	Project HQ - Wall survey - River Front & Centre	Strategy	River					
Utilise <u>both</u> sides of the river not just one.	20.11.17	Project HQ - Wall survey - River Front & Centre	Both	River					
Promote our birdlife. This should be available at a cultural centre. (foreshore)	20.11.17	Project HQ - Wall survey - River Front & Centre	Strategy	River					
Floating down the river is a main activity for all ages in the town. Designated / cleared areas along river where we can get in / out, as opposed to climbing through sticks.	20.11.17	Project HQ - Wall survey - River Front & Centre	Both	River					
Connectivity with lagoons and promote connection into forest. (foreshore)	20.11.17	Project HQ - Wall survey - River Front & Centre	Both	River					
Memorial Park – built 1900 old original pump house – well is 20 feet deep – put glass to on it "The Water Park". Chimney stack. Historically <u>valued buildings</u> at Memorial Park.	20.11.17	Project HQ - Wall survey - River Front & Centre	Strategy	River					

Deniliquin Public Space Strategy						DPS	S Pro	ects	
Community Feedback/comments received Every comment received has been carefully considered in the context of an overall vision for Deniliquin, individual strategies and / or individual plans.					Welcome to Deni	Deni Central	River Front & Centre	Living Lagoons	Strategy/Vision
	Date received	Feedback source	Plan / Strategy / Both	Topic					
Scotts park. Zip line, something new and exciting, some art mixed into playground, darker colours, different to other	04.09.17	Project HQ - Wall	ERCOSS	Scotts Park					
places, be experimental and fun! It's all about being fun!	12.00.17	survey	Plan	Charles and the second					
Redevelopment of street trees in urban streets to re-tree our landscape with themed plantings	13.09.17	Project HQ - Wall survey	Pidn	Street trees					
More trees creating an arbour type area in a specific space	26.09.17	Project HQ - Wall	Plan	Street Trees					
Remove the trees in Cressy street opp. Target and replace with something that looks better. Short growing trees that do	26.09.17	survey Project HQ - Wall	Plan	Street Trees					
not have to be cut down all the time Creating a space where tourism can flourish is where Deni has missed the mark. Displaying our beautiful river to allow	13.09.17	survey Online DPSS survey	Plan	Tourism					
for social & community enjoyment.	12.00.17		<u>Current</u>	T. t.					
	13.09.17	Online DPSS survey	Strategy	Tourism					
Growth of Tourism, we have a very pretty town on the river which I feel has not been promoted as much as it could have been in the past.	18.09.17	Online DPSS survey	Strategy	Tourism					
Have more tourist attractions - places that Deni will be remembered for	04.09.17	Project HQ - Wall	Strategy	Tourism					
Entertainment for visitors to the town so they go away thinking about the town and want to come back and stay another	26.09.17	survey Project HQ - Wall	Strategy	Tourism					
night Something in town to show off the town,. Point of difference "Who We Are" eg. Lockhart's park with Stuart Taylor	26.09.17	survey Project HQ - Wall	Strategy	Tourism					
Artwork		survey							
4 post camp! Where is this up to	26.09.17	Project HQ - Wall survey	Strategy	Tourism					
Free camping site in town eg. On at Balranald with integrated information about town and surrounds, day trips from here.	26.09.17	Project HQ - Wall survey	Strategy	Tourism					
Revive 4 post camp, Deni locals and visitors love it. Edward council could acquire it from Murray River Council	26.09.17	Project HQ - Wall survey	Strategy	Tourism					
Whilst keeping our heritage, upgrading where required eg play equipment to show visitors we are continually	20.11.17	Project HQ - Wall	Strategy	Tourism					
developing & re thinking aspect of town to be with the times. Promote our "regions" productivity agriculture and environment ie rice industry, bitten bird, plains wanderer.	20.11.17	survey Project HQ - Wall	Strategy	Tourism					
	12.00.17	survey - Deni Central	DL	T					
A better streetscape in the CBD More done to eradicate pigeons	13.09.17 04.09.17	Online DPSS survey Project HQ - Wall	Plan Both	Town centre Town centre					
		survey							
More residential development in CBD - particularly re-adapting old buildings for this purpose	04.09.17	Project HQ - Wall survey	Both	Town centre					
Streetscape beautification	16.08.17	Project HQ - Wall survey	Plan	Town centre					
Improve connection between street and Waring gardens		Project HQ - Wall	Plan	Town centre					
Crispe st (land opposite Peppin Motel Inn) - Landscape competition/community garden - park land	04.09.17	survey Project HQ - Wall	Plan	Town centre					
Crispe st - avenue of trees in centre of st - signs into Deni - drive into town through landscape area	04.09.17	survey Project HQ - Wall	Plan	Town centre					
		survey							<u> </u>
More park seats and street trees in town	13.09.17	Project HQ - Wall survey	Plan	Town centre					
Transform Napier St – unify look of streets, vegetation	14.09.17	Project HQ - Wall	Plan	Town centre					
Laneway near Bronte's – pergola with vine and outdoor eating	14.09.17	survey Project HQ - Wall	Plan	Town centre					
39861		survey							

Document Set ID: 39861 Version: 5, Version Date: 22/06/2018

Deniliquin Public Space Strategy						DPS	S Pro	je c ts	
Community Feedback/comments received Every comment received has been carefully considered in the context of an overall vision for Deniliquin, individual strategies and / or individual plans.					Welcome to Deni	Deni Central	River Front & Centre	Living Lagoons	Strategy/Vision
	Date received	Feedback source	Plan / Strategy / Both	Topic					
Waring gardens – wall needs to go open garden up to the street	14.09.17	Project HQ - Wall	Plan	Town centre					<u> </u>
	10.00.17	survey	Plan	Tauna aantua					
All streetscapes throughout the town centre need plants - native plants! Incentives or help for shop owners to do up their shop fronts uniformly. A bit more modernised - if not at least clean up.	18.09.17 26.09.17	Online DPSS survey Project HQ - Wall	Both	Town centre Town Centre					──
incentives of help for shop owners to do up their shop fronts uniformly. A bit more modernised - it not at least clean up.	20.09.17	survey	DOM						
Create a more defined CBD and include central residential development. That would include a more food focused	26.09.17	Project HQ - Wall	Plan	Town Centre					
cultural environment Love the idea of linking the lagoons and improving connectivity/ pathway connections between them - It'd give tourists a	06 10 17	survey Online DPSS survey -	Both						
reason to stop in the town and take a walk. We should look more at opening up Waring Gardens on to Cressy Street - Cressy is very busy (too busy), and I think the business of the traffic really deters people from taking the time to walk through Waring Garden	06.10.17	Deni Central	Both	Town centre					
	20.11.17	Project HQ - Wall	Strategy	Town centre					
shops could have surplus art / cultural displays, several buildings just require a paint job.		survey							
Avenues of trees, shops coming out onto foot path, regular community events in CBD.	20.11.17	Project HQ - Wall survey - Deni Central	Both	Town centre					
Clean up shops etc. Paint, more trees etc.	20.11.17	Project HQ - Wall survey - Deni Central	Both	Town centre					
Clean up the streets – Feddy pigeons.	20.11.17	Project HQ - Wall survey - Deni Central	Both	Town centre					
Replace photos of Deni townfolk on walkway near Devour Café in Cressy Street. The present ones are tatty plus it's a areat showcase for the town.	20.11.17	Project HQ - Wall survey - Deni Central	Both	Town centre					
Not enough seats around town for blokes to sit on while they are waiting for their wives.	20.11.17	Project HQ - Wall	plan	Town centre					
I would like to see a landscaping plan developed for Hardinge Street - this is a main entry into town and needs to be	20.09.17	survey - Deni Central Online DPSS survey	Plan	Town entries					
presented better.	20107117								
Tree planting with guards for all entrances into town	04.09.17	Project HQ - Wall	Plan	Town entries					
Barham Road. Causeway between Watson's Drilling and Riverwatermatic. Create park/tree planting/lake. Do something with it! Create a park that relates to timber industry (redgum), drive in for caravans etc with town information.	13.09.17	survey Project HQ - Wall survey	Plan	Town entries					
Fix terrain so it can be mown Sculptures and native landscape plantings in vacant land at far end of Crispe st	13.09.17	Project HQ - Wall	Plan	Town entries					
		survey							
Metal 'Deniliquin' signs – cant be seen at night, need to be lit up	14.09.17	Project HQ - Wall survey	Plan	Town entries					
The road to the cemetery is very ugly. It can make the trip to the cemetery a bit sadder. Could more trees be planted? Could fences be built with some perennial creepers? Or some walls with murals? Any loveliness PLEASE	14.09.17	Project HQ - Wall survey	Plan	Town entries					
The road near the railway near Coles	14.09.17	Project HQ - Wall survey	Plan	Town entries					
I would like to see the area known as Lions Park (off Faulkiner St within the road reserve) developed into a fenced rest area with public toilets, landscaping including large trees, picnic tables and playground equipment to invite people to enter the town via Crispe Street (you would need to include signage along Cobb Hwy advising of this area).	20.09.17	Online DPSS survey	Plan	Town entries					
Entry to town from 'Deni' sign to be taken care of. Utes lining the roads	26.09.17	Project HQ - Wall survey	Plan	Town Entries					
Family.friendly and safe, which it just doesn't give at the moment. The main street through the north side is in horrid disrepair with businesses looking like abandoned buildings and unkempt houses with vehicle wrecks all over the place. Looks like a makeshift hobo village. Hopefully people make it over the bridge before deciding to get out of there	06.10.17	Online DPSS survey - Welcome to Deni	Strategy	Town entries					

Document Set ID: 39861 Version: 5, Version Date: 22/06/2018

Deniliquin Public Space Strategy						DPS	S Pro	je c ts	
Community Feedback/comments received Every comment received has been carefully considered in the context of an overall vision for Deniliquin, individual strategies and / or individual plans.					Welcome to Deni	Deni Central	River Front & Centre	Living Lagoons	Strategy/Vision
	Date received	Feedback source	Plan / Strategy / Both	Topic					
Who gives a shit about signs. View of the river, a nice park with a BBQ and a green lawn says a lot more about a town	06.10.17	Online DPSS survey -	Plan	Town entries					
than some shit sign that no one reads. There alright but a bit of colour wouldn't hurt	06.10.17	Welcome to Deni Online DPSS survey -	Both	Town entries					
Yes! Absolutely! The fact that you're asking the question means you know it should. You're seeking clarification through slow and pointless surveys instead of taking action so if you fuck it up you can say you consulted the community. You'd be half way through getting shit done if you just made decisions.	06.10.17	Welcome to Deni Online DPSS survey - River Front & Centre	Strategy	Town Entries					
Welcoming trees, green spaces, "A place to stop".	20.11.17	Project HQ - Wall survey - Welcome to Deni	Strategy	Town Entries					
Town entry signs look best when the sky can be seen through the cut out letters, rather than greenery.	20.11.17	Project HQ - Wall survey - Welcome to Deni	Strategy	Town Entries					
Deniliquin signs are great, should be looked after. A stopping area nearby would be great just before town with rubbish bins and chance to take photo of / with the signs. People love it, especially ute muster time.	20.11.17	Project HQ - Wall survey - Welcome to Deni	Strategy	Town Entries					
Signs are long way off road but I like the style.	20.11.17	Project HQ - Wall survey - Welcome to Deni	Strategy	Town Entries					
Increase signage heading towards memorial park for football, netball & golf club & river.	20.11.17	Project HQ - Wall survey - Welcome to Deni	Strategy	Town Entries					
Use north tennis courts for multiple uses, tennis, use of hall, yard.	20.11.17	Project HQ - Wall survey - Deni Central	Both	Town Entries					
Do what needs to be done to fix the town hall	16.08.17	Project HQ - Wall survey	Strategy	Town hall					
Maintaining/fixing the town hall. Both internally and externally and make it a space the public can use	04.09.17	Project HQ - Wall survey	Strategy	Town Hall					
Town hall - keep façade and build behind it something we can use	04.09.17	Project HQ - Wall survey	Strategy	Town hall					
Repair/paint (light colour) Town Hall - Possibly add a sections for SW music	04.09.17	Project HQ - Wall survey	Strategy	Town hall					
Town hall maintained but more functional	14.09.17	Project HQ - Wall survey	Strategy	Town hall					
Keep the town hall. We have lost too many buildings. Echuca benefits from their historic precinct. If need be re-invent use of town hall. It could be exciting	14.09.17	Project HQ - Wall survey	Strategy	Town hall					
Art precinct at town Hall as its such a beautiful building and it is like a piece of art itself	14.09.17	Project HQ - Wall survey	Strategy	Town hall					
Please consider toilets at Community Gardens	17.08.17	Oursay website	Both	Universal access					
Disabled toilet at community gardens	16.08.17	Project HQ - Wall survey	Both	Universal access					
My friend wants a better baby change facility than is presently available	16.08.17	Project HQ - Wall survey	Both	Universal access					
Wide cement paths to run through parks so that wheelchairs, pushers, bikes could use safely	26.09.17	Project HQ - Wall survey	Both	Universal Access					
Edward river oval - caravan parking walk into town	16.08.17	Project HQ - Wall survey	Plan	Vehicle circulation					

Deniliquin Public Space Strategy						DPS	S Pro	je c ts	
Community Feedback/comments received Every comment received has been carefully considered in the context of an overall vision for Deniliquin, individual strategies and / or individual plans.					Welcome to Deni	Deni Central	River Front & Centre	Living Lagoons	Strategy/Vision
	Data marked	Providence and a second	Disco / Circula and / Death	Tania					
	Date received	Feedback source	Plan / Strategy / Both	Торіс					_
Long term truck parking away from Rams oval	16.08.17	Project HQ - Wall survey	Plan	Vehicle circulation					
Make Crispe st entry to town. Hardinge st - industrial entrance	04.09.17	Project HQ - Wall	Plan	Vehicle circulation					
Harding st	04.09.17	Project HQ - Wall	Plan	Vehicle circulation					†
Signage to caravan parks for travellers needs upgrade	13.09.17	survey Project HQ - Wall	Plan	Vehicle circulation					<u> </u>
Napier Street - still needs to facilitate cars and caravans coming into Deni	16.08.17	survey Project Launch -	Plan	Vehicle circulation					
Saleyards - could have a long term truck parking space, possibly with access to showers etc	16.08.17	conversation Project Launch -	Plan	Vehicle circulation					
Town bus - timetable to be displayed at bus stops	26.09.17	Project HQ - Wall	Strategy	Vehicle Circulation					
Truck parking (so they don't block view of on-coming traffic)	26.09.17	Project HQ - Wall	Plan	Vehicle circulation					
Electric car charging station - 'tesla' nothing between Mildura and Albury	26.09.17	survey Project HQ - Wall	Both	Vehicle Circulation					
Healthy built environment is needed to encourage physical activity - to make us less reliant on our cars.	20.11.17	Project HQ - Wall	Strategy	Vehicle circulation					
Leave Napier Street as it is – no trees or pedestrian islands, too distracting for motorists.	20.11.17	survey Project HQ - Wall	Both	Vehicle circulation					
NO, change it! ✓✓ YES	20.11.17	survey - Deni Central Project HQ - Wall	Both	Vehicle circulation					<u> </u>
One way street – Cressy between roundabouts. Open up Waring Gardens.	20.11.17	survey - Deni Central Project HQ - Wall survey - Deni Central	Both	Vehicle circulation					
Cressy Street between bank buildings along Waring Gardens is too busy – make one way or mall.	20.11.17	Project HQ - Wall survey - Deni Central	Both	Vehicle circulation					1
A thriving, beautiful town with easy access to the river with cafes, restaurants and parks easily visible and open all weekend.	11.09.17	Online DPSS survey	Strategy	Vision					
Vibrant, active community working together, ensuring we foster an open inviting and embracing environment that we are all proud of, where reasons to leave are few and mentioned little	11.09.17	Online DPSS survey	Strategy	Vision					
Population Growth through Jobs Growth	13.09.17	Online DPSS survey	Strategy	Vision					-
I would like to see Deniliquin embrace diversity of our people and nurture existing residents rather then always looking	13.09.17	Online DPSS survey	Strategy	Vision					
outside of the township for the solution. There is plenty here which, with support, would have the town humming along. I									
would like to see Deniliquin appreciate and invest in the people who are here. Have a cinema could be a great goal. Nowadays, miss everything's called culture.	13.09.17	Online DPSS survey	Strategy	Vision					
Draw on the skills of local people who already have well established networks across all of the above areas. They have		Online DPSS survey	Strategy	Vision	+				
historical knowledge of what, where why and how but are often reluctant to speak up because council brings in experts									
from larger towns that don't understand that in a small rural community it is usually the same people and businesses that									
are expected to support every new idea Where we all work together to build a strong community - take down the things that separate us - remove the block	18.09.17	Online DPSS survey	Strategy	Vision					
between business, government and community			chicagy						
A strong vibrant future. A future with employment options, high speed internet for all-an incentive for families to move			Strategy	Vision					
here due to our lifestyle, but can work remotely.						 			
Arts and culture experiences for community and tourists, whilst opportunities to experience and enjoy the wonderful Edward River. Lets make the most of this powerful strategy			Strategy	Vision					
We need to value the natural environment more than in the past both throughout the town and by the river.	18.09.17	Online DPSS survey	Strategy	Vision	+	1			

Deniliquin Public Space Strategy						DPSS Projects Meicone to Deni Meicone to Centre Meicone to Centre			
Community Feedback/comments received Every comment received has been carefully considered in the context of an overall vision for Deniliquin, individual strategies and / or individual plans.					P	Deni Central		Living Lagoons	Strategy/Vision
	Date received	Feedback source	Plan / Strategy / Both	Торіс					
The Waring Gardens need a massive reinvigoration with both more plants and trees and paths that are more user	18.09.17	Online DPSS survey	Strategy	Vision					
friendly for all including older and disabled people. There needs to be an arts and cultural precinct consisting of both a designated gallery space and artists studios that	18.09.17	Online DPSS survey	Strategy	Vision					
could accommodate visiting artists. The artist studios could utilise the empty shops and be pop up in nature. Artists from outside the region need to be attracted to coming to the area. This would greatly invigorate the local community and promote the area.									
I would like to see great public space facilities to enjoy, usable spaces and facilities along the Edward River, and pedestrian links to public spaces.	20.09.17	Online DPSS survey	Strategy	Vision					
A town that encourages/supports innovation and start ups, perhaps a dedicated 'public space'	16.08.17	Project HQ - Wall	Both	Vision					
A town that builds strength across the community and leaves no one behind. Everyone needs to contribute	16.08.17	survey Project HQ - Wall survey	Strategy	Vision					
Celebrate the Local	16.08.17	Project HQ - Wall survey	Strategy	Vision					
Celebrate the Rural	16.08.17	Project HQ - Wall survey	Strategy	Vision					
Paint feddy	04.09.17	Project HQ - Wall survey	Strategy	Vision					
We should have a cinema	04.09.17	Project HQ - Wall survey	Strategy	Vision					
We need a Woolworths, please	04.09.17	Project HQ - Wall survey	Strategy	Vision					
More facilities for young adults. Cinema, games area etc !!!	04.09.17	Project HQ - Wall survey	Strategy	Vision					
Drive in movie theatre	04.09.17	Project HQ - Wall survey	Strategy	Vision					
Farm produce tour trail	13.09.17	Project HQ - Wall survey	Strategy	Vision					
Night life/clubs	13.09.17	Project HQ - Wall survey	Strategy	Vision					
Underground power to create garden friendly areas	13.09.17	Project HQ - Wall survey	Strategy	Vision					
Move showgrounds and pony club to racecourse to create a horse precinct	13.09.17	Project HQ - Wall survey	Strategy	Vision					
'Public places are for people'	16.08.17	Project Launch - conversation	Strategy	Vision					
More young families	16.08.17	Project Launch - conversation	Strategy	Vision					
Would like Deni public places to draw inspiration from European public places - see photos provided for examples	20.09.17	Email to ERC	Strategy	Vision					
More jobs, more industry for Deni, proposed Dongsam Ethanol plant (CO2 byproduct), ADME fuels plan to develop alternative fuels (CO2 used as catalyst)	16.08.17	Project Launch - conversation	Strategy	Vision					
Regional Branding Strategy (Murray Irrigation & ERC) underway. 'Harvesting the knowledge', may lead to prospectus to encourage investment in Southern Riverina		Project Launch - conversation	Strategy	Vision					
Deni doesn't have much to offer businesses. Found it unwelcoming. Moving to a place where the community and Council actively welcome new residents. Considers Deni real estate and rates to be overpriced. People who get things down in	16.09.17	Project HQ - conversation	Strategy	Vision					
Deni tend to be newcomers. What are we today! Contemporary stories	26.09.17	Project HQ - Wall	Strategy	Vision					
39861		survey							

			DPS	S Pro	je c ts	
		Welcome to Deni	Deni Central	River Front & Centre	Living Lagoons	Strategy/Vision
Plan / Strategy / Both Topic	ic					
Strategy Visior						
Strategy Vision	on					
Strategy Vision	on					
Strategy Vision	on					
Strategy Vision	on					
Strategy Visior	on					-
	ring Gardens					
Plan Wari	ring Gardens					
	ring Gardens					
Plan Wari	ring Gardens					
Plan Wari	ring Gardens					
Plan Wari	ring Gardens					
Plan Wari	ring Gardens					
Plan Wari	ring Gardens					
Plan Wari	ring Gardens					
Plan Wari	ring Gardens					
Plan Wari	ring Gardens					
Both Wari	ring Gardens					
Plan Wari	ring Gardens					
Plan Wari	ring Gardens					
Plan Wari	ring Gardens					
Both Wari	ring Gardens					
	ring Gardens					
Both	Wa	Waring Gardens	Waring Gardens	Waring Gardens	Waring Gardens	Waring Gardens

Deniliquin Public Space Strategy						DPS	S Pro	je c ts	
Community Feedback/comments received Every comment received has been carefully considered in the context of an overall vision for Deniliquin, individual strategies and / or individual plans.					Welcome to Deni	Deni Central	River Front & Centre	Living Lagoons	Strategy/Vision
	Date received	Feedback source	Plan / Strategy / Both	Topic					
Obtain black swans for water area of Waring Gardens.	20.11.17	Project HQ - Wall survey - Living Lagoons	Strategy	Waring Gardens					
Pheasant in Waring Gardens walks up and down the fence. Can it be set free? Suitable adjustments are required for the well being of these birds. Great initiative.	20.11.17	Project HQ - Wall survey - Living Lagoons	Strategy	Waring Gardens					
YES! And a masterplan to oversee management of park including plantings, new structures. Maybe a makeover of the lagoon. (Waring Gardens)	20.11.17	Project HQ - Wall survey - Living Lagoons	Both	Waring Gardens					
YES! So many other visitors. Town always upgrading to keep it exciting and a place to come back to. (Waring Gardens)	20.11.17	Project HQ - Wall survey - Living Lagoons	Strategy	Waring Gardens					
Waring Gardens need an overhaul. Upgrade playground would be excellent. Trees need revitalizing and in some cases removed and new trees planted.	20.11.17	Project HQ - Wall survey - Living Lagoons	Both	Waring Gardens					
NO fix the existing one and keep working on the garden. 🗸 Agree (Waring Gardens Playground)	20.11.17	Project HQ - Wall survey - Living Lagoons	Both	Waring Gardens					
Encourage and facilitate sustainability - eg. Residential naturestrips alternatives to grass. No plastic bags	16.08.17	Project HQ - Wall survey	Strategy	Waste					
SET UP KERB SIDE RECYCLING IMMEDIATELY. It's embarrassing that council is doing a feasibility study climate change isn't going away and I'm sure it's pretty damn feasible to try to save the environment. Also when i have friends visit from Melbourne they call us backwards yokels who don't even recycle; it's seriously embarrassing.	29.08.17	Online DPSS survey	Strategy	Waste					
Recycling	04.09.17	Project HQ - Wall survey	Strategy	Waste					
More bins in bushland areas	04.09.17	Project HQ - Wall	Strategy	Waste					
Improve the environmental issue out at the Deniliquin waste disposal depot. The lack of containment of waste is effecting wildlife and the environment in general. Working bees and maintenance needs to take place, to restore the environment outside the waste depot as waste is blowing over the fence onto the outside environment		survey Project HQ - Wall survey	Strategy	Waste					
More bins around Deniliquin as rubbish is being dumped, especially roads heading out of town	04.09.17	Project HQ - Wall	Strategy	Waste					
More bins around the waterways	04.09.17	survey Project HQ - Wall	Strategy	Waste					
More dog poo bags around town	04.09.17	survey Project HQ - Wall	Strategy	Waste					
Recycling	13.09.17	survey Project HQ - Wall	Strategy	Waste					
	26.09.17	survey Project HQ - Wall	Strategy	Waste					
the south side of the river would help More places where teens can hang and express themselves	04.09.17	survey Project HQ - Wall	Strategy	Young people					
An activity that 12+ can have fun with	04.09.17	survey Project HQ - Wall survey	Strategy	Young people					

Deniliquin Public Space Strategy						DPS	S Proj	je c ts	
Community Feedback/comments received Every comment received has been carefully considered in the context of an overall vision for Deniliquin, individual strategies and / or individual plans.					Welcome to Deni	Deni Central	River Front & Centre	Living Lagoons	Strategy/Vision
	Date received	Feedback source	Plan / Strategy / Both	Торіс					<u> </u>
Less stupid decisions based on the whinging of a couple vocal locals. More promotion of the river. Pull down the old crappy buildings lining the river on prime realestate and make public spaces, cafes and parks. Tourism out of Victoria is a stable industry, grasp it. Relying almost exclusively on cropping to bring money to town is bad juju. You need drought proof industry. Develop the airport, look what it did for Toowoomba in Queensland. Couple years open and that town has had exponential growth. Incentives for small business start ups would be good. Rent free shop fronts in the endless empty buildings for the first 6 months might bring small business to town. Invest in recreation, I've lived a lot of places and seen a lot of churches become cinemas but never the other way around. I've never seen a KFC close down either. You might think a council and staff full of locals is a good things but you're all so insular you don't even see everyone around you succeeding as you fail. Pull your sox up and start getting shit done. And not bloody change rooms for existing netball teams, or repairs to football fields, because apart from the 90 minutes they're being used, these facilities don't generate revenue. Bring sustained revenue streams in through development of new facilities, not touching up shit for volcall locals. The locals might whinge and cry fowl but guess what, they're not going to leave because you didn't top dress the local footy field for them, despite most of these clubs having more dollars than sense. Events like the ute muster should be directed as part of the approval to hold the event that they must source X% of their works locally. I was speaking to a local business owner recently and asked him if the ute muster bought in any work and he went red with rage, saying the muster doesn't support the town at all. They don't source shit locally. If the government is going to give them half a mil to keep their dusty cousin fucking cluster fuck running the least they could do is spend money and source goods		Online DPSS survey	Strategy						

LM·LA Deniliquin Public Space Strategy Links to further information

Deniliquin Public Space Strategy Precedents

Environmental

Australian Natural Heritage Charter

http://www.environment.gov.au/system/files/resources/56de3doa-7301-47e2-8c7c-9e064627a1ae/files/australian-natural-heritage-charter.pdf

Buildings That Breathe Brisbane CC

https://www.brisbane.qld.gov.au/sites/default/files/20160929-nwc-design-guide-btb-full-document.pdf Cooling Guide Targets a Long Hot Summer

http://citygreen.com/wp-content/uploads/2017/09/cooling-guide-targets-a-long-hot-summer-ebook-1.pdf Good Access-Good Business-Infographic – Melbourne City Council

http://www.melbourne.vic.gov.au/sitecollectiondocuments/good-access-good-business-infograph.pdf

Good for Business - Walking & Cycling Friendly Streets

https://www.heartfoundation.org.au/images/uploads/publications/Good-for-business.pdf

Kingston - Good Access is Good Business Factsheet

http://www.kingston.vic.gov.au/Services/Disability/Good-Access-Good-Business

Launceston Flood Emergency Social Media Blitz

http://www.abc.net.au/news/2016-09-19/social-media-blitz-during-flood-emergency-wins-praise/7856134 Stormwater Drains Living Streams

https://the conversation.com/more-than-just-drains-recreating-living-streams-through-the-suburbs-83345

South Perth Foreshore – Strategy and Management Plan

https://southperth.wa.gov.au/docs/default-source/5-future/project-and-places/south-perth-foreshore/spf-inter-project-and-places/south-perth-foreshore/spf-inter-project-and-places/south-perth-foreshore/spf-inter-project-and-places/south-perth-foreshore/spf-inter-project-and-places/south-perth-foreshore/spf-inter-project-and-places/south-perth-foreshore/spf-inter-project-and-places/south-perth-foreshore/spf-inter-project-and-places/south-perth-foreshore/spf-inter-project-and-places/south-perth-foreshore/spf-inter-project-and-places/south-perth-foreshore/spf-inter-project-and-places/south-perth-foreshore/spf-inter-project-and-places/south-perth-foreshore/spf-inter-project-and-places/south-perth-foreshore/spf-inter-project-and-places/south-perth-foreshore/spf-inter-places/south-perth-foreshore/s

 $strategy-and-management-plan.pdf?sfvrsn = \texttt{225}fdbd_\texttt{6}$

Strathfieldsaye Town Centre Urban Design Framework

https://www.bendigo.vic.gov.au/sites/default/files/2016-08/Strathfieldsaye_UDF_Concept_Design.pdf

Urban Forest Strategy – Melbourne City Council

http://www.melbourne.vic.gov.au/sitecollectiondocuments/urban-forest-strategy.pdf

Wallan Masterplan and Urban Design Framework

https://engagingmitchellshire.com/wallantowncentreplan

Climate change and trees on Blueprint for Living

http://radio.abc.net.au/programitem/pgrVamNmeV?play=true

Economic

Basin Plan - GMID socio-economic impact assessment http://www.mda.asn.au/Source/news/Basin%20Plan%20Impact%20GMID_Final_13%20October.pdf Baw Baw Planning Scheme – Small Towns and Rural Settlements http://planning-schemes.delwp.vic.gov.au/schemes/bawbaw Business and Innovation Strategy - Moira Shire http://www.moira.vic.gov.au/Business_Investment/Reports_and_Strategies/Business_and_Innovation_ Strategy_2013-2016 Launceston Way-finding Signage https://www.launceston.tas.gov.au/Business-and-Development/Major-Projects#Launceston-City-Heart-Project-2 Riverina Murray Regional Plan 2017
http://www.planning.nsw.gov.au/~/media/Files/DPE/Plans-and-policies/riverina-murray-regional-plan-2017.
ashx
How shopping centres are changing to fight online shopping
http://www.abc.net.au/news/2017-09-05/how-shopping-centres-are-changing-to-fight-online-shopping/8875058
Small Towns Big Returns - Nhill
https://www.ames.net.au/files/file/Research/19933%20AMES%20Nhill%20Report%20LR.pdf
Transitioning Towns Toolbox
http://www.rdv.vic.gov.au/?a=1159239

Social

Beyond Blue to Green : The Benefits of contact with nature for mental health and well-being https://das.bluestaronline.com.au/api/prism/document?token=BL/0817 Designer public dunnies: Civic dignity in small public architecture https://architectureau.com/articles/designer-public-dunnies-civic-dignity-in-small-public-works/ Resilient Melbourne

https://resilientmelbourne.com.au/wp-content/uploads/2016/05/COM_SERVICE_PROD-9860726-v1-Final_ Resilient_Melbourne_strategy_for_web_180516.pdf Rural and Regional – Young People and Transport https://docs.education.gov.au/system/files/doc/other/rural_and_regional_young_people_and_transport.pdf

Further Info links

Town centre activations & growth in small towns

http://www.ames.net.au/files/file/Research/19933%20AMES%20Nhill%20Report%20LR.pdf http://www.abc.net.au/local/stories/2014/09/26/4095296.htm http://www.sbs.com.au/news/article/2015/05/31/nsw-offer-refugee-visas-condition-rural-living http://architectureau.com/articles/2015-national-architecture-awards-heritage-2/#img=2

Employment Precinct

http://www.bendigoadvertiser.com.au/story/1292596/million-dollar-move-for-brewhouse/ https://www.environment.gov.au/system/files/resources/d9d59500-c950-4953-8fb6-bodaa5bffadc/files/bestpractice-case-studies.pdf

Services and Infrastructure

Apps for Democracy https://vimeo.com/4450950 http://www.theguardian.com/australia-news/2015/jul/15/leaf-letters-fan-mail-melbourne-trees-pours-inaround-the-world

Aged Care

http://www.australianageingagenda.com.au/2014/07/30/dutch-model-offers-alternative-approach-home-care/ http://www.gizmodo.com.au/2014/02/inside-an-amazing-village-designed-just-for-people-with-dementia/ http://www.abc.net.au/radionational/programs/lifematters/building-for-the-third-age/6625886 http://www.upmoments.com/man-asks-an-old-lady-why-shes-alone-on-cruise/ https://www.seniorsonline.vic.gov.au/get-involved/grants/improving-liveability-for-older-people

Edward River Council Document Set ID: 39861 Version: 5, Version Date: 22/06/2018

LM·LA

Deniliquin Public Space Strategy

Appendix cont. Links to further information

Community centre

 $http://www.architecture and design.com.au/awards {\tt -1/2014-winners/the-commons-by-breathe-architecture-named-best-of}$

http://www.the fifthe state.com.au/business/innovators-fringe-elements/radical-apartments-after-the-product of the state of the state

commons-the-nightingale-keeps-ruffling-feathers/72333

 $http://www.architecture and design.com.au/awards {-1/2014-winners/university-of-queensland-global-change-institute-b}{\label{eq:architecture}} http://www.architecture.archi$

Affordable Housing

https://msd.unimelb.edu.au/transforming-housing-affordable-housing-all https://msd.unimelb.edu.au/sites/default/files/docs/Affordable%20Housing%20Summit%20Options%20 Paper_for_web.pdf http://www.ahuri.edu.au/publications/download/ahuri_60322_fr http://www.ahuri.edu.au/downloads/publications/EvRevReports/AHURI_Final_Report_No195_Affordable_ housing_urban_renewal_and_planning.pdf https://msd.unimelb.edu.au/sites/default/files/docs/Getting%20to%20Yes%20Literature%20Review.pdf http://www.uws.edu.au/__data/assets/pdf_file/0019/164620/models_of_sustainable_and_affordable_ housing_for_local_govt.pdf

http://www.smartgrowth.bc.ca/Portals/0/Downloads/SGBC_Affordable_Housing_Report_2007.pdf

Community Capacity Building

http://www.ecovoice.com.au/ethical-enterprise-conference-back-in-2015-due-to-popular-demand/ http://moralfairground.com.au/ethical-enterprise-conference-2015-eec-program/ https://www.marion.sa.gov.au/community-leadership-program http://www.ourcommunity.com.au/leadership/leadership_article.jsp?articleId=489 http://www.scdc.org.uk/media/resources/what-we-do/building-comm-cap/building_community_capacity_ resource_for_cld.pdf

Youth

https://docs.education.gov.au/system/files/doc/other/rural_and_regional_young_people_and_transport.pdf http://innovationnation.fya.org.au/ http://edgarandjoes.ca/ http://www.charcoallane.com.au/ http://www.charcoallane.com.au/news/3-charcoal-lane-awarded-diners-choice-award

Heritage and interpretation

http://sharemuseumseast.org.uk/videos/

Edward River Council Document Set ID: 39861 Version: 5, Version Date: 22/06/2018

